Environmental Impact Study-Gilwood Farms Inc.

Final Report

Prepared for: Gilwood Farms Inc.

Report prepared by: Neil Morris, Consulting Ecologist Report Reference # 21-18.2

TABLE OF CONTENTS

1.0	INTR	ODUCTION	1
1.1	Bac	kground	1
1	.1.1	Property Description	1
1	.1.2	Environmental Constraints.	
1	.1.3	Severance Proposal	2
	.1.4	EIS Rationale and Objectives	
1.2	Sco	pe of Work	
2.0		HODOLOGY	
2.1		view of Existing Information	
2.2		-Site Monitoring	
	.2.1	Avian Monitoring	
2	.2.2	Surveillance of Other Fauna	6
2	.2.3	Botanical Inventory	7
2	.2.4	Ecological Land Classification	7
2	.2.5	Aquatic Features and Wetlands	8
3.0	PHYS	SICAL CHARACTERISTICS	9
3.1		pography	
3.2		ls and Geology	
3.3		drology	
3.3	1130	urorogy	10
4.0	ECOL	OGICAL CHARACTERISTICS	11
4.1	Veg	getation Communities	11
4	.1.1	Forest Communities	11
4	.1.2	Wetland Communities	13
4	.1.3	Cultural Communities	14
4.2	Vas	scular Plants	14
4.3	Bire	ds and Bird Habitat	15
4.4	Am	phibians and Reptiles	16
4.5	Ma	mmals	16
4.6	Aqı	uatic Ecology	17
4.7		prity Species	
4.8		nificant Wildlife Habitat	
	.8.1	Area-Sensitive Bird Breeding Habitat	
	.8.2	Special Concern and Rare Wildlife Species	
	.8.3	Seeps and Springs	
	.8.4	Snake Hibernaculum	
5 0	A 75 T A 7	VCIC OF DOTENTIAL IMPACTS	22
5.0		LYSIS OF POTENTIAL IMPACTS	
5.1	Pric	ority Species	23
5.2	_	nificant Wildlife Habitat	
5.3		tlands	
5.4	Wa	tercourse	25

Environmental Impact Study – Gilwood Property

5.5	Si.	onificant Woodlands	25
	_	gnificant Woodlands	
	5.1	Woodland Size	
5.:	5.2	Forest Stand Characteristics	26
5.:	5.3	Ecological Characteristics	27
5.:	5.4	Water Protection	27
5.:	5.5	Woodlands Summary	
6.0	CON	CLUSIONS AND RECOMMENDATIONS	29
6.1	Su	mmary of Existing Conditions	29
6.2	Su	mmary of Potential Impacts	29
6.3	Mi	tigation and Enhancement Recommendations	30
6	3.1	Priority Species	
6	3.2	Woodlands	
6	3.3	Significant Wildlife Habitat	31
6	3.4	Watercourse	
6	3.5	Restoration and Enhancement.	
6.4	Po	licy Interpretation	32
7.0	REFE	ERENCES	35

LIST OF APPENDICES

Appendix A – Existing Environmental Constraint Mapping

Appendix B – Plan of Severance and Site Plan

Appendix C – Site Photos

LIST OF TABLES

- Table 1 Summary of Vegetation Community Characteristics
- Table 2 Plant Species Observed at the Gilwood Property
- Table 3 Bird Species Observed at the Gilwood Property
- Table 4 Priority Bird Species Reported for OBBA Square 17NK86
- Table 5 Reptile and Amphibian Species Reported for OARA Square 17NK86
- Table 6 NHIC Element Occurrences (EO) near the Gilwood Property

LIST OF FIGURES

- Figure 1 Property Location
- Figure 2 Ecological Land Classification
- Figure 3 Key Site Features

Acronyms and Abbreviations

ANSI Area of Natural and Scientific Interest

BBS Breeding Bird Survey bgs below ground surface

COSEWIC Committee on the Status of Endangered Wildlife in Canada

COSSARO Committee on the Status of Species at Risk in Ontario

DBH Diameter (of a tree) at breast height

EIS Environmental Impact Study
ELC Ecological Land Classification

ha hectare(s)

masl meters above sea level

MECP Ministry of Environment Conservation and Parks

MNRF Ministry of Natural Resources and Forestry

NHS Natural Heritage System

NHIC Natural Heritage Information Centre

OBBA Ontario Breeding Bird Atlas

OARA Ontario Amphibian and Reptile Atlas

OP Official Plan

SAR Species at Risk

SARA Species at Risk Act (Canada)

SOCC Species of Conservation Concern

SWH Significant Wildlife Habitat

VaSL Vasey Sandy Loam

1.0 INTRODUCTION

1.1 Background

1.1.1 Property Description

This Environmental Impact Study (EIS) report is in reference to the ~4 hectare (ha) property located at 1230 Sandy Bay Road in the Town of Penetanguishene, County of Simcoe. The property is legally known as Part Lot 14, Concession 3, Penetanguishene. The property is currently owned by Gilwood Farms Inc. For the purposes of this report, this land is referred to hereafter as the "Gilwood Property", or simply the "Property". The property location is depicted in Figure 1.

At present, the Property is largely occupied by woody vegetation with the site of a long-standing single-family residence (recently demolished) and associated infrastructure located in a small clearing in the southwest corner of the Property. In the Simcoe County Official Plan (OP), the land-use designation for the Property is "Rural". Under the Town of Penetanguishene OP, the Property is also primarily designated as "rural" with the exception of a small stream corridor across the north half of the Property that is zoned "Environmental Protection".

1.1.2 Environmental Constraints

The current understanding of potential environmental constraints of relevance to the Property is based in part on review of mapping of formal feature delineations available from several sources, including:

- the Simcoe County and Penetanguishene OPs and supporting on-line mapping resources,
- Natural Heritage mapping available from the Ministry of Natural Resources and Forestry (MNRF) or Land Information Ontario (LIO), and

Copies of relevant constraint maps are provided in Appendix A.

There are a few key features identified within or near the Property which could generally trigger the need for an EIS in the event that development of some form and extent was proposed for the Property. These are;

- the presence of Significant Woodlands, mapped as Environmental Protection Overlay in Schedule B1 of the Town OP, throughout almost the entirety of the Property,
- the presence of a small "unevaluated wetland" in the north half of the Property, as mapped by the County and MNRF, and

• the presence of a small watercourse, also as mapped by the County and MNRF, in the north half of the Property.

Any development proposed that extends within these features or is within their respective adjacent lands would be subject to a requirement for an EIS. In regard to Significant Wildlife Habitat (SWH) or critical habitat for Species at Risk (SAR), comprehensive mapping of these features has not been compiled, but their presence is a possibility to consider at any site at the outset of an EIS. The presence of forest cover throughout the majority of the Property generally increases the potential for SAR or SWH presence.

There are no Provincially Significant Wetlands (PSWs) or Areas of Natural and Scientific Interest (ANSIs) within 120 m of the Gilwood Property. The St. Andrews PSW complex lies about 320 m southwest of Property at the closest point, and there is no discernable hydrological connectivity between this wetland complex and the Property. The PSW complex also encompasses St. Andrews Lake (also known as Penetang Lake) which is about 700 m southwest of the Property. This lake also represents the closest ANSI to the Gilwood Property. In absence of any ANSI or PSW any closer than 300 m from the Property, there is no requirement to assess any potential impacts on such features.

1.1.3 Severance Proposal

The current owner is planning to submit an application for consent for a severance that would create five (5) new residential lots on the west half of the Property, with about half of the Property on the east side to be the retained parcel. One of the proposed new lots is currently encompasses the site of the residence and associated infrastructure. All of the five new lots would eventually be the site of new single-family residential development.

1.1.4 EIS Rationale and Objectives

With the proposed severance, some of the newly created lots would overlap with the identified natural heritage features, and/or their adjacent lands. The confines of the new lots are such that eventual development would be expected to trigger one or more policies pertaining to natural heritage protection. This EIS has been undertaken with the overall objective of determining whether the proposed severance and subsequent residential development within the newly created lots can generally occur without adverse impacts on the relevant natural heritage features. The findings and recommendations of this EIS are provided as a basis for modifications to development plans if such modifications are warranted to mitigate potential adverse effects on natural heritage features. In absence of a final detailed Site Plan, the findings of the EIS are primarily focused on general severance feasibility. Additional assessment may be required in support of any subsequent planning applications.

1.2 Scope of Work

The scope and content of this EIS are site-specific and have been developed to address possible concerns related to the natural heritage features that have been identified for the Property.

The scope and content of this EIS were developed with the intent of being consistent with the requirements specified in Section 3.10.8 of the Penetanguishene OP (2018). The EIS is in support of an application for consent for only five residential lots, and a plan of subdivision is thus deemed not to be necessary. In the case of an application for consent for five lots of severance, the level of detail necessary to demonstrate conformity with relevant policies is less than typically required for higher level approvals (e.g. approval of a plan of subdivision). Accordingly, this EIS has been conducted as a "Scoped" EIS.

An initial review at the outset of this EIS determined that the proposed new lots encompass natural heritage features that could function as constraints to eventual residential development. In considering those constraints, the proposed layout of the new lots was subject to adjustment so that there would be some level of *a priori* reduction of risk of adverse effects on the various natural heritage features of interest. These proposed new lots occupy just under 2 ha on the west side of the Property, and are characterized as follows:

- Lots 1 and 2 overlap the small watercourse that traverses the Property,
- Lot 2 encompasses the unevaluated wetland which measures about 0.17 ha,
- portions of Lots 3 and 5 are within 30 m of the unevaluated wetland and the small watercourse, and
- all lots encompass areas that are mapped as Significant Woodland.

This EIS has been undertaken with a focus on the potential impacts of future development on the features and functions within and immediately adjacent to the proposed new lots. The coverage and level of detail of on-site surveillance are intended to allow focused assessment of the area of the new lots, and also to be able to consider the general natural environment throughout the rest of the Property.

The characterization of the Property and relevant features is based primarily on direct onsite surveillance. To effectively address the identified EIS requirements, this field surveillance has included:

- Direct examination of slope/topography, conveyance features (ditches, swales, streams), and overburden characteristics within and adjacent to the Property, to understand hydrological processes and potential connectivity between the area of potential development and associated aquatic features.
- Inventory of terrestrial biota with a focus on identification of SAR or species of conservation concern (SOCC) that may be present. This includes a botanical

- survey, a breeding bird survey (BBS), and incidental surveillance of other fauna (amphibians, reptiles, mammals).
- Direct assessment of forest communities within and near the proposed new lots, including community composition (e.g. species, age/size class, relative density), forest strata characteristic, soil characteristics, and wildlife presence and utilization.

The information acquired through the on-site monitoring has been combined with existing information from other sources to complete the required site characterization. Further details of monitoring methods are provided in Section 2.

2.0 METHODOLOGY

The work undertaken to allow the preparation of this EIS Report has included two main components;

- 1. a desktop review of previously recorded information regarding the characteristics of the Property and adjacent lands, and
- 2. focused on-site monitoring of the Property, with a focus on the confines of the proposed new lots.

The assessment herein collectively considers the findings of the desktop review and the on-site monitoring in a weight-of-evidence manner, with primary emphasis on site-specific data.

The following sections describe the methods employed in conducting the various components of environmental monitoring for the purposes of this EIS. In summary, the methodology adopted for the monitoring documented herein was developed to provide results appropriate to the stated objectives, and is based on standard accepted protocol where such protocol have been established.

A handheld GPS unit (Garmin model "GPSmap 76") was used to delineate key features, to measure areas of features, and to provide the geographic coordinates of any key natural heritage features of relevance. All coordinates have been obtained and reported using the Universal Transverse Mercator (UTM) coordinate system and NAD83 datum.

2.1 Review of Existing Information

A review of existing information of relevance to the Gilwood Property was completed prior to completion of on-site monitoring. Several sources of information have been consulted for this purpose, including:

- o Simcoe County's web-based interactive GIS mapping tool,
- o the Natural Heritage Information Centre (NHIC) on-line database,
- o on-line natural feature mapping available from Land Information Ontario (LIO),
- o the Ontario Breeding Bird Atlas (OBBA) (Cadman et al, 2007) and associated database (Bird Studies Canada (BSC) *et al.*, 2021),
- o the Ontario Reptile and Amphibian Atlas on-line database (Ontario Nature), and
- o the Soil Survey of Simcoe County (Hoffman, Wicklund and Richards, 1962).

The information obtained in this review has served in part to determine certain characteristics of the Property, and also in part to identify possible features to receive focused attention during the on-site monitoring efforts.

Information from several of the sources noted above was also used to complete initial screening in regard to the possible presence of Species at Risk (SAR). The available information of relevance has ultimately been combined with results of direct surveillance of the Property to assess SAR presence (see Section 4.7).

2.2 On-Site Monitoring

The on-site surveillance reported herein was conducted during four separate visits to the Property during June and July of 2019 and June and September of 2021. The timing of site visits was intended to allow for adequate seasonal coverage of the various specific monitoring efforts. Timing was also determined in consideration of appropriate weather conditions for specific monitoring efforts. The dates and times of site visits are as follows:

- 19 June 2019 approx. 7:00 a.m. to 4:00 p.m.
- 08 July 2019 approx. 7:30 a.m. to 2:00 p.m.
- 20 June 2021 approx. 8:00 a.m. to 5:00 p.m.
- 17 September 2021 approx. 11:00 a.m. to 4:00 p.m.
- 12 April 2022 approx. 3:00 5:30 p.m.

2.2.1 Avian Monitoring

A focused breeding bird survey (BBS) was completed at the Gilwood Property following a wandering surveillance approach. BBS surveillance was completed over the full extent of the days on which the Property was visited during the months of June and July. Those visits were conducted during daylight hours, including the period of 7:00 a.m. to 10:00 a.m.. All surveillance activity was completed during periods when there was no active precipitation and wind conditions were rated either 0 or 1 on the beaufort scale.

The BBS gave focused attention to any indications of the possible presence of SOCC or SAR, particularly within the area of the proposed new lots. Wandering surveillance was conducted throughout the Property, noting all individual bird occurrences and breeding evidence while traversing the Property throughout day and evening hours. The habitat and location of each bird observed during surveillance was noted, along with notes regarding activity (foraging, in flight, singing, etc.). Wandering surveillance was completed on all days on which the Property was visited, and gave coverage to all vegetation communities identified within the Property.

2.2.2 Surveillance of Other Fauna

During all site visits, all observations of amphibians, reptiles and mammals on or near the Property were recorded, along with any other evidence of faunal presence (e.g. foot prints, scat, skin sheds, and burrows).

2.2.3 Botanical Inventory

Surveillance of terrestrial vascular plant species was completed on each day the Property was visited following a basic "wandering transect" approach to determine the presence and general distribution of plant species within the Gilwood Property. The vascular plant inventory was conducted to provide coverage of each of the proposed lots, and also each distinct ecological community delineated within the Property (see Section 4.2). Focused attention was given to the possible presence of any plant SAR or SOCC that have been identified as possibly present within or near the Property (see Section 4.7).

2.2.4 Ecological Land Classification

The vegetation communities within the Gilwood Property have been assessed following the Ecological Land Classification (ELC) methodology described by Lee *et al.* (1998). This approach generates classification and mapping of ecological communities down to a size of approximately 0.5 hectares or less. ELC of the Property was completed through the following general task sequence:

- initial site reconnaissance to ascertain major community types, topography, and soil characteristics,
- subsequent delineation of community distribution using satellite imagery and aerial photos for a first approximation of ELC, and
- further detailed site monitoring to refine initial ELC approximation. Each distinct community was examined to determine soil characteristics and to determine the major woody and non-woody plant species present.

To facilitate characterizations of soil conditions (texture, moisture regimes) vertical soil profiles were completed in multiple locations within each distinct community type. Soil profiles were completed to a depth of 0.5 to 1 m below ground surface (bgs) using a hand-auger.

The detailed site monitoring included examination of physiographic attributes such as topography/slope, surface soil profiles, and the possible presence of elevated water table. Within each identified unit, the following information regarding vegetation cover was recorded:

- Relative species composition and percent cover of trees and shrubs, where present
- Caliper and height range of trees in wooded units, and
- General under-storey characteristics and non-woody species composition.

Through other specific monitoring efforts, the habitat function of each unit was also assessed and recorded.

2.2.5 Aquatic Features and Wetlands

The on-site surveillance of the Gilwood Property included direct examination of all identified aquatic features within the Property. The primary aquatic features of interest are the small watercourse that flows across the north half of the Property and the associated riparian wetland (see Figures 2 and 3). Examination of the watercourse included the visual assessment of several standard habitat variables (substrate type, inwater and riparian vegetation, flow characteristics), and visual surveillance for the presence of aquatic biota (macrophytes, invertebrates, fish, amphibians). Amphibian vocalization surveys and/or surveys for larval amphibians were not conducted, based on an absence of any evidence that the wetland exhibits standing water of temporal persistence that might be conducive to amphibian breeding.

The wetland feature located within the Property was examined in regard to core attributes of hydrology and ecology. Wetland characteristics were determined following the principles described in the OWES manual (MNR, 2014). Hydrological characterization included the identification of any discernable sources of hydrological input, observations of relative flow volume, direct observations of standing water presence or indicators thereof (e.g. high water marks on trees), and examination of drainage characteristics of the overburden within the wetland and surrounding lands. The main focus of these efforts was to determine the hydrological connectivity between the upland portions of the Property and the wetland and watercourse features. The examination of hydrological connectivity was particularly focused on the area of the newly proposed lots.

The ecological attributes of the wetland were ascertained in part through the biological monitoring efforts conducted throughout the Property. All monitoring efforts (plant, bird, mammal, amphibian and reptile surveys) encompassed the wetland area.

3.0 PHYSICAL CHARACTERISTICS

3.1 Topography

Elevation within the Gilwood Property ranges from about 229 meters above sea level (masl) near the intersection of Sandy Bay Road and Gilwood Park Drive to a low of about 215 masl in northeast corner. The overall average grade of about 5% exhibits relatively uniform distribution over the diagonal axis of the Property. The moderate slope is evident in proposed lots 1 -3 along Gilwood Park Drive, with each lot sloping away from the high point at roadside. Lot 4 exhibits slightly more modest sloping toward the northeast corner of the Lot and otherwise occupies a relatively flat plateau that occupies the southwest corner of the Property. That plateau extends along Sandy Bay Road into the front half of proposed Lot 5, with the prevailing slope encountered in the rear half of the lot. Overall, all to the proposed lots slope away from their respective frontages to some degree.

In the back half of proposed Lots 1 and 2, there is a short but sharp decline in elevation associated with the watercourse and adjoining riparian wetland. The watercourse and wetland features occupy a small valley that is demarked by relatively abrupt outer ridges. Between its outer ridges the valley is relatively flat and measures up to about 30 m wide at the wetland core. The valley floor forms a small plateau that sits about 1-2 m below surrounding grade, with the active stream channel itself slightly recessed within the plateau. North of the wetland area, the watercourse remains within a confined valley that is slightly shallower (i.e.,~0.5 to 1 m below grade) and eventually narrows to width of only 5 m or less before exiting the Property.

3.2 Soils and Geology

Overburden in the area of the Gilwood Property consists of well-sorted outwash materials developed primarily on calcareous bedrock. The Simcoe County soil survey (Hoffman et al., 1962) indicates the presence of Vasey Sandy Loam (VaSL) throughout the Property. This is a calcareous and non-calcareous sandy loam till with good drainage. The Vasey soils are somewhat prone to erosion but soil loss can be prevented if relatively steep areas remain vegetated.

Direct examination of soils within the Property as part of this EIS has confirmed the general presence of the VaSL soil profile throughout the Property. In addition, examination of soil profiles within the wetland area identified the presence of a surface layer of organic soil to a depth of up to 30 cm below ground surface (bgs), underlain by saturated sandy loam. Very small pockets of shallow organic surface soil were also found to be present in association with seepage areas found on the east half of the Property (see Section 3.3 and Figure 3).

3.3 Hydrology

The overall hydraulic gradient in the area around the Property is generally toward the northeast, more or less following the small watercourse. The watercourse is a first-order feature that is about 800 m long, effectively originating just west of Gilwood Park Drive and eventually discharging to the outer waters of Penetang Harbour. About 160 m of the watercourse lies within the Property, with about 120 m of that length encompassed within a riparian wetland feature that measures about 0.17 ha. The watercourse and associated wetland are the only surface features with direct hydrological connectivity to the Property. Over the period of monitoring, flow within the watercourse was observed to be intermittent within the Property and standing water was generally absent within the wetland.

The initial direction of drainage within Proposed Lots 1, 2 and 3 is generally toward the watercourse and wetland area. Proposed Lots 4 and 5 would appear to drain toward the lower part of the Property in the northeast, with perhaps some minor portion of these lots draining directly toward the section of watercourse that traverses the Property, via proposed Lot 3.

Within all lots, there is very limited evidence of concentrated surface runoff conveyance into the wetland and watercourse. In proposed Lot 2, a single short rill was observed on the west edge of the wetland valley. There was no flow in the rill at any time over the period of surveillance. In the presence of well-drained sandy loam soils, stormwater is likely subject to relatively rapid infiltration, and the extent to which lot drainage would be in the form of surface flow is expected to be low. During surveillance of the Property, there were several indicators of shallow groundwater movement within the Property. In parts of the riparian wetland, water table elevation appeared to be slightly above the water level in the adjacent stream channel. The stream channel also had scattered patches of watercress, which is generally an indicator of groundwater inflows. In addition, groundwater seepage zones were observed in the lower portions of the retained parcel (see Figure 3). Overall, it appears that shallow groundwater discharge originating within or upgradient (west) of the Property is a substantive hydrological input to the small wetland area, and also to the upper reaches of the watercourse to a lesser degree.

4.0 ECOLOGICAL CHARACTERISTICS

The following sections describe the ecological characteristics of the Gilwood Property. Results of on-site monitoring and review of existing information are summarized in Tables 1 to 5. Figures 2 and 3 depict various relevant features discussed herein.

4.1 Vegetation Communities

The delineation of vegetation communities within the Gilwood Property is intended to identify communities at a scale that has meaning and relevance to the overall objectives of the EIS. To facilitate the delineation, vegetation communities within the Property have been delineated following the ELC system of Lee *et al.* (1998). ELC mapping generally identifies distinct community patches of 0.5 ha or larger, with patches measuring less than 0.2 ha typically not delineated. For the purpose of this EIS, some patches <0.2 ha in size have been delineated and described to ensure that all features and functions of possible relevance are considered in the assessment.

Under the ELC system, a total of seven distinct community types have been identified within the noted zones (see Figure 2). Each community type and its ecological functions are briefly described in the following sections, with a summary of main attributes provided in Table 1. Representative photos of each of the community types are provided in Appendix C.

4.1.1 Forest Communities

Fresh-Moist Oak Sugar Maple Deciduous Forest (FOD9-1)

In the northwest corner of the Property, the elevated portions of proposed Lots 1 and 2 bordering Gilwood Park drive are occupied by a forest community that is consistent with Fresh-Moist Oak Sugar Maple Deciduous Forest (FOD9-1) under the ELC system. In this area, Red Oak is a dominant canopy constituent, with Sugar Maple, Trembling Aspen and White Ash exhibiting a secondary presence, often as subcanopy specimens. In a previous EIS (Azimuth, 2003), the forest cover in the area surrounding the Property was identified as being largely consistent with the FOD9-1 community type. Within the Gilwood Property, this forest community is somewhat mixed age and exhibits some degree of structural layering. There is a general absence of late maturity tree specimens, with canopy specimens are mostly 20 to 30 cm diameter at breast height (DBH). Some specimens in the range of 30 to 60 cm DBH are present, most notably in the most elevated portion of the proposed lots near Gilwood Park Drive.

In terms of ecological function, the patch of FOD9-1 community within Lots 1 and 2 appears to support a modest diversity of birds, including several species with forest habitat preferences, but no *interior* forest species (see Table 3). Regionally common

mammals are also present, but there is no indication of significant habitat function for fauna of any type. No Priority Species have been observed in this forest patch.

Dry-Fresh Poplar Deciduous forest (FOD3-1)

With the slight decline in elevation moving east from the road toward the wetland and watercourse, there is decline in the dominance of Oak and an increase in the presence of Trembling Aspen and White Birch. Approaching the watercourse, the forest community is generally consistent with the Dry-Fresh Poplar Deciduous forest (FOD3-1) community type. This community types occupies around 20% of proposed Lots 1 and 2. Its ecological functions are effectively the same as those of the adjoining FOD9-1 community.

Dry Fresh Sugar Maple Deciduous Forest Ecosite (FOD5)

Over a large portion (~3 ha) of the Property, including portions of proposed Lots 2, 3, 4 and 5 and most of the retained parcel, Sugar Maple is a dominant canopy constituent. The Maples are variable in size and density, and occur with a varying mix of other deciduous tree species. In the more elevated portions of the Property, including most of the confines of the proposed Lots, the Sugar Maples occur with White Ash, scattered Red Oak, Basswood and Trembling Aspen. This forest cover is consistent with the Dry Fresh Sugar Maple Deciduous Forest Ecosite (FOD5) ELC community type. In lower elevations away from the road frontages, the Sugar Maples are still dominant but there is a greater presence of Aspen and Birch, and in some lower spots there are also Red Maple and some White Elm. In these lower areas, the community characteristics are generally consistent with the Fresh-Moist Sugar Maple - Hardwood Deciduous Forest (FOD6-5) ELC category.

Throughout this community type, there is variability in tree size and the canopy characteristics. Overall, a majority of canopy specimens are < 30 cm DBH, but there are scattered clusters and individual specimens in the range of 30 to 60 cm DBH. This includes clusters of Red Oak in the elevated area close to Sandy Bay Road, where the community composition approaches that of the Oak Sugar Maple community (FOD9-1) encountered in the front portions of Lots 1 and 2.

Based on available information, the ecological function of the forest cover within the FOD5 community is largely similar to that of the FOD9-1 and FOD3-1 communities. The FOD5 community differs in that it includes some forest that would generally be considered "interior" (i.e., forest that is more than 100 m from the outer forest edge), as depicted in Figure 3. It also encompasses a few groundwater seepage locations which can support specific habitat functions (also depicted in Figure 3).

Fresh Moist Black Walnut Lowland Deciduous Forest (FOD7-4)

There is a small (~0.2 ha) pocket abutting Sandy Bay Road, overlapping proposed Lot 5 and the retained parcel, where Black Walnut are a dominant canopy constituent. The walnut are scattered around an old stone building foundations. They are generally fairly large (30 to 50 cm) and even-aged, and some or all of the Walnut may have been planted. The mix of trees occurring with the Walnut includes Basswood, White and Red Ash, Black Locust and Sugar Maple. The ground cover is relatively dense and includes species typically found in relatively moist areas (e.g. Avens, Jewelweed). This forest patch is generally consistent with the Fresh Moist Black Walnut Lowland Deciduous Forest (FOD7-4) community type under the ELC system.

In terms of ecological function, this forest cover does not support any unique ecological function, partly as a result of its small size. The old stone foundation found within this patch might function as a hibernaculum site for any snakes that might be present within the Property. The potential hibernaculum site is discussed as a candidate Significant Wildlife Habitat (SWH) function in Section 4.8

4.1.2 Wetland Communities

The unevaluated wetland feature, measuring about 0.17 ha, is effectively the riparian area of the small watercourse where it traverses proposed Lot 2. The wetland is delimited by a small ridge, demarking an abrupt transition between wetland and upland communities. The outer perimeter of the wetland area is within the drip-line of upland deciduous trees. Aspen tend to be fairly prevalent near the wetland edge. There is a limited presence of woody vegetation within the confines of the wetland itself, including specimens of Red and Black Ash, Aspen and Elm, along with some specimens of Elderberry, Red-osier Dogwood and other shrubs. The majority of the wetland area is relatively devoid of woody growth, and dominated by a dense cover of ferns (including Sensitive Fern) and Spotted Jewelweed. The wetland is characterized by a layer of organic soil to 25-30 cm, overlying sandy loam. The core of the wetland is generally consistent with a Mineral Meadow Marsh (MAM3) community under the ELC system.

Upstream and downstream of the wetland area, the watercourse is bordered by patches of similar assemblages of primarily hydrophilic plant species, but the spatial extent is very confined and delineation as a wetland feature is not warranted. Similarly, small patches of hydrophilic plants that occur in association with groundwater seepage areas are not delineated as wetland communities.

Because of the small size of this patch of wetland and an absence of persistent standing water, the associated faunal assemblages are not significantly comprised of species with obligate wetland habitat requirements.

4.1.3 Cultural Communities

In the southwest corner of the Property there is an area of about 0.12 ha surrounding the old residential site in proposed Lot 4. This area has been cleared in the past and is now occupied by young specimens of trees and shrubs that are often found at disturbed sites. This includes White Ash, Black Locust, Black Walnut and Trembling Aspen. These trees are relatively small (mostly <10 cm DBH) and even aged. There is an absence of a solid canopy, allowing for relatively dense layer of herbaceous ground cover. cover is mix of species typical of disturbed sites, including several species that are considered to be invasive. On the outer perimeter of this area, the tree cover includes conifer specimens that were likely planted as well as mid-aged specimens of White Ash and Black Walnut along the road frontages. On the north side, Sugar Maples are establishing from the adjacent FOD5 forest community. Overall, the tree cover within this area is reflective of relatively recent anthropogenic disturbance, and the current level of tree cover is generally enough to warrant an ELC designation as Cultural Woodland (CUW) (i.e., tree cover >35%). This area is in a state of regenerative transition, likely to eventually evolve to a Sugar Maple community similar to that encountered in the adjacent FOD5 community.

4.2 Vascular Plants

The detailed plant species list for the Gilwood Property is provided in Table 2. This list reflects two-season monitoring over the period of June to September.

A total of 113 vascular plant species have been identified within the Property. Of those that are native to Ontario, all are ranked as "Secure" (S5) or "Apparently Secure" (S4) in the Province. Black Ash is the only plant species observed within the Property that has been subject to assessment by either COSEWIC or COSSARO as a possible Species at Risk (SAR). In November 2018, COSEWIC released their assessment of Black Ash and recommended a status of *Threatened* for this still relatively common tree species. Black Ash has not yet been added to Schedule 1 of the Federal Species at Risk Act (SARA). COSSARO has recently assessed Black Ash as *Endangered* and it has been added to Schedule 2 of Ontario Regulation 230/08 as of 26 January 2022. However, the Ontario Government has also announced a 2-year postponement of the onset of regulatory prohibitions under the Endangered Species Act (ESA) and regulations made under the act. The Provincial Ranking of this relatively common species is "Apparently Secure" (S4). The presence of this tree as a *Priority Species* is discussed further in Section 4.7.

The terrestrial plants found within the Property consist of a mix of native and non-native species. A total of 33 (29%) of the plant species identified within the Property are non-native, and 17 of these are considered by various sources to be invasive in Ontario. Non-native and/or invasive species are encountered in all vegetation communities, but are notably more prevalent in proposed Lots 3, 4 and 5 in closer proximity to the existing residence. The invasive species in this area include substantial patches of several that are considered highly invasive and which generally warrant management efforts (e.g. Japanese Knotweed, Lily-of-the-valley, and Dog-strangling Vine).

About 19% of the vascular plant species encountered within the Property are species which grow primarily in wet conditions (i.e., coefficient of wetness is -3 or lower). These plants are generally limited in distribution, associated primarily with the identified watercourse and riparian wetland area within the Property. There are a few herbaceous hydrophilic species which are more widely distributed within the Property, mostly in the areas that are set back from the road in the area that will be the retained lot. Otherwise, the general lack of hydrophytes in the area of the proposed five new lots reflects the relatively well-drained nature of the Property.

Only six of the plant species recorded within the Property have a Coefficient of Conservatism of 7 or higher. These species were encountered mostly within the wetland area or pockets of relatively mature forest within the Property or within wetland areas. None of these species were abundant or widespread. The implications are that the Property is generally occupied by plant species that are not typical of long-standing communities. Even within the most mature forest cover, most species are not indicative of communities that are long-standing or reflective of later stages of succession.

There are only a few plant species that exhibit relatively high abundance and/or distribution within the Gilwood Property. This includes primarily a few deciduous tree species (Sugar Maple, Trembling Aspen, Red Oak) and also various ferns (e.g. Sensitive Fern and Ostrich Fern) to a lesser extent.

4.3 Birds and Bird Habitat

A full list of all bird species that have been observed at or near the Property is provided in Table 3. The species listed in Table 3 include those observed during most recent monitoring in 2019 and 2021, as well as species reported from previous study of the adjoining property to the immediate north and east of the Gilwood Property.

In total, 43 species of bird have been observed within or near the Property. This includes 18 species observed immediately within the confines of the Gilwood Property, and 25 which have been observed during surveillance of adjacent lands during separate studies. Only three species were confirmed as breeding within the Gilwood Property boundary, and another seven species were indicated as "probable" breeders. All species with some evidence of breeding observed during study of adjacent lands have been assigned "possible" breeding status in this current context.

The Provincial ranking of 33 of the species observed at or near the Property is "secure" (S5), and the remaining 10 species are ranked as "apparently secure" (S4). In terms of breeding habitat preference, 22 of the species observed are considered forest species and 21 are habitat generalists or early succession species. Seven of the species on record are recognized as area-sensitive and/or a forest interior species. Of these, only two (Ovenbird, Red-breasted Nuthatch) were indicated as present within the immediate confines of the Property. The occurrences of these species were confined to the area of

the retained parcel, which does encompass an area of nearly 1 ha that meets the standard criterion for interior forest (i.e., more than 100 m from forest edge). The potential presence of interior habitat and area-sensitive bird communities is discussed as a candidate Significant Wildlife Habitat (SWH) function in Section 4.8.

The Gilwood Property lies within Ontario Breeding Bird Atlas (OBBA) square 17NK86. Data have been obtained for this square and considered as regional context for the Property. The local breeding status determined through the OBBA is included as context in Table 4. The OBBA surveillance of square 17NK86 has identified 123 species of bird with some evidence of breeding within the 100-km² area of this square. Of these species, 20 have been subject to assessment by COSEWIC and/or COSSARO. As of the date of this report, eight of the 20 have been deemed to be Not at Risk. The 12 species on record for the area in question that are currently identified as Endangered, *Threatened* or *Special* Concern are summarized in Table 5. The OBBA data indicate most of these species are either "possible' or "probable" breeders in square 17NK86, with the Barn Swallow being the only "confirmed" breeder during the last atlas period (2001-2005). The Eastern Wood-pewee was the only species that was observed during the surveillance of the Property in 2019 and 2021, and this species is considered to be a "probable" breeder within the Property. The observed occurrences of this species were confined to the outer margins of the Property. Further discussion of the Eastern Wood-pewee as a Priority Species is provided in Section 4.7.

4.4 Amphibians and Reptiles

A review of the Ontario Amphibian and Reptile Atlas (OARA) indicates the presence of number of species or amphibian and reptile within NHIC square 17NK86. Table 4 summarizes the five turtle species and five snake species that are indicated as present in this area (*i.e.*, within 10 km of the Gilwood Property). No amphibian species were observed within or near the Property during direct surveillance or during previous surveillance of immediately adjacent properties in 2003 or 2019. A single specimen of Eastern Gartersnake was observed on the west side of the retained parcel in April 2022, constituting the only reptile occurrence recorded during surveillance of the Property.

The area of five proposed lots is occupied by moist wooded habitat, but in absence of vernal pools or other areas of standing water the conditions in these woodlands are generally not supportive for most of the reptile and amphibian species reported for the area. The small wetland area within the Property does not exhibit standing water of depth or duration that would be conducive to the presence of breeding amphibians or turtles.

Overall, there is no expectation of the presence of amphibians or reptiles in significant number during critical life-cycle processes (e.g. reproduction).

4.5 Mammals

Monitoring of the Gilwood Property has revealed direct evidence of the presence of only four mammal species within the immediate confines of the Property. This includes

White-tailed Deer (*Odocoileus virginianus*), Porcupine (*Procyon lotor*), Eastern Chipmunk (*Tamias striatus*), Red Squirrel (*Tamiasciurus hudsonicus*) and Grey Squirrel (*Sciurus carolinensis*). All of these mammal species are ranked as "secure" (S5) in the province of Ontario and are common in Simcoe County. It is considered likely that several other regionally common species of mammal (e.g. raccoon, skunk, coyote) are occasionally present within the Property. None of the mammals evidenced in the general vicinity of the Property are considered to be SOCC or SAR.

In regard to bats, there are several species which are regionally present and which include a number of SAR. The vegetation communities found within and around the CBSA are relatively young, and there is an absence of larger dead or dying trees that might contain hollows, cavities, large bark flakes and crevices that could function as roosting or hibernation sites. The density of large (>25 cm DBH) snag trees is estimated as less than 10 per hectare, which is considered a threshold for potential function as maternal roosting habitat for local bat species. Rock outcrops, caves or other sites that could serve as hibernation sites are not found on or near the Property. The presence of bats is discussed further as potential Priority Species (Section 4.7).

Overall, the likelihood of presence within the Property of mammal species that are of conversation concern is considered to be very low, and not likely to be meaningful to the viability of the local or regional populations.

4.6 Aquatic Ecology

The watercourse within the north half of the Property is largely characterized by a meandering channel that is also partly braided within a relatively broad riparian wetland. The meander belt is approximately 5 m wide on average. The stream channel itself is about 0.5 m wide on average, with substrates that are about 60% sand, 30% gravel and 10% small cobble. The depth of the active channel is generally in the range of 5 to 10 cm, and the flow is predominantly riffle flow. There is a minor presence of in-stream cover with the exception of small patches of aquatic macrophytes, primarily watercress. The surrounding forest habitat provides considerable high over-head cover. The watercourse exhibits an intermittent flow regime within Property, with very minimal residual pooling during periods of no flow.

Between the Property and the point of discharge to Penetang Harbour, there does not appear to be any barriers to fish movement. The average grade over the length of the watercourse is about 5%. No fish were observed in the watercourse at the times of surveillance. Overall, it appears that the watercourse could directly support the presence of fish during protracted periods of flow. At a minimum, the watercourse can be assumed to function as *indirect* fish habitat.

4.7 Priority Species

For the purpose of this EIS, the term "Priority Species" includes:

- 1. any species with a provincial (sub-national) conservation status rank (SRank) of S1, S2, S3 or SH, or otherwise considered rare in Ontario, and
- 2. any species that has been designated as either *Endangered*, *Threatened*, or *Special Concern* by either the Committee on the Status of Endangered Wildlife in Canada (COSEWIC) or the Committee on the Status of Species at Risk in Ontario (COSSARO).

The term "Species at Risk" (SAR) is applied to those included in regulatory listings as *Threatened* or *Endangered*, and thus subject to certain regulatory prohibitions. The term "Species of Conservation Concern" (SOCC) is generally applied to species other than those legally designated as *Threatened* and *Endangered*. Species of any of the noted designations are all tracked by the Natural Heritage Information Centre (NHIC).

The potential presence of SAR within or near the Property was initially examined in a manner consistent with guidance prepared by the Ministry of Environment, Conservation and Parks (MECP, 2019). Several sources of existing information were consulted to identify SAR that are on record for the area within a few km of the Property. This includes:

- the NHIC Element Occurrences (EO) for the area within 3 km of the Property, as summarized in Table 6,
- the most recent results of the Ontario Breeding Bird Atlas (OBBA) for the 10-km x 10-km Square 17NK86, which encompasses the Property, as summarized in Table 4, and
- the results of the Ontario Amphibian and Reptile Atlas (OARA) for Square 17NK86 as summarized in Table 5.

The likelihood of occurrence of identified Priority Species within or in very close proximity to the Property has been assessed in consideration of the specific habitat requirements of each species. Direct surveillance of the Property was also conducted with focused attention on the possible presence of the Priority Species known to be present in the general area of the Property.

The NHIC Element Occurrence (EO) records include any species that are considered herein as Priority Species. NHIC EO records were obtained for the 1-km grid segments within 2 - 3 km of the Property (12 grid squares in total). A summary of the EO listings for these squares is provided in Table 6. A total of eight species are listed. As discussed in Section 4.4, data from the OBBA for Square 17NK86 indicate the presence of a total of twelve Priority Species in the area of the Property. This includes four species also included in the NHIC records for the area. Data from the OARA (Table 5) indicate a total of 10 Priority Species of reptile or amphibian in the area of the Gilwood Property, including three species that are also on record in the NHIC EO. The only NHIC listed species not included in the OARA dataset is the Massassauga. The last observation of this species recorded by the NHIC is from 1969, and the likelihood of occurrence of this species in the area around the Property at this time is extremely remote.

In total, the existing information sources that have been consulted indicate the presence of 23 Priority Species in relatively close proximity to the Gilwood Property. Direct surveillance of the Property in 2021 has included a series of specific monitoring efforts that address the possible presence of these and any other Priority Species. Through site surveillance, the presence of only one of the 23 species on record was indicated within the Property; the Eastern Wood-pewee. The Eastern Wood-pewee may nest in many types of wooded habitats, but it is most commonly associated with the mid-canopy layer in forest stands of intermediate age and in mature stands with little under-story vegetation. The Wood Thrush will nest in woodlands as small as 3 ha, but it is reported to be area-sensitive and prefers forest stands with tall trees and thick under story. The forest cover within the area of the proposed lots is not ideal for the Wood Thrush but is somewhat suitable for the Eastern Wood-pewee. The Eastern Wood-pewee was observed in the vicinity of the proposed lots during surveillance, and it is generally possible that either species could nest in the area in the future. Otherwise, the habitat requirements of the other 21 listed species are generally not met to any significant extent within the Gilwood Property.

In addition to the species identified in existing databases, on-site monitoring identified the presence of one other Priority Species. Black Ash is a common species in Ontario that has recently been assessed by COSSARO and listed as *Endangered*, but subject to a 2-year postponement of the onset of regulatory prohibitions. A few young specimens of Black Ash were found in the wetland area that is located largely in the rear of proposed Lot 2. This is a hydrophilic tree species that is found in wetland or lowland areas. Suitable conditions for Black Ash are not found elsewhere within the proposed lots and specimens of this tree were not found during surveillance of the upland portions of the lots.

In regard to general concerns regarding species-at-risk bats, there are several bat species that can be found, at least on occasion, in Simcoe County. This includes four that are listed as Endangered: Tricolored Bat (Perimyotis subflavus), Little Brown Myotis bat (Myotis lucifugus), Northern Myotis (Myotis septentrionalis), and the Eastern Smallfooted Myotis (Myotis leibii). The Northern Myotis is generally encountered in coniferous forest, while the three other species-at-risk bats are each common to deciduous or mixed forest habitat. All four species could theoretically be found within or immediately adjacent to the Property. The likelihood of presence of maternal colonies is dependent on the local abundance of large (≥25 cm DBH) snags/cavity trees. Within and adjacent to the proposed lots, there are few tree specimens that could be regarded as favorable snag trees. The density of snag trees does not meet the density requirement for high quality maternity roost habitat (i.e., >10 snags/hectare). The Property does not encompass or border any occurrences of Cliff-Cave ecosites and does not contain any features (caves, crevices) that could serve as hibernacula. Overall, there is some possibility of occasional and intermittent presence of species-at-risk bats within or near the Property, but there is no reason to expect the concentrated presence of bats for hibernation or maternal roosting purposes.

Other than the two noted Priority Species (Eastern Wood-pewee, Black Ash), all flora and fauna observed on or near the Gilwood Property are from relatively secure populations and do not warrant any consideration as conservation concerns. The other Priority Species on record within the general area have not been observed within the Property, and the preferred habitats of most of these species are generally not present to any meaningful extent within the Property. The Wood Thrush is the only other Priority Species on record for the area that might be present to some meaningful extent within the Property.

4.8 Significant Wildlife Habitat

The information available for the purpose of this EIS has been reviewed in specific consideration of the potential presence and implications of Significant Wildlife Habitat (SWH) within the Gilwood Property. The analysis of potential SWH presence and impacts is based on guidance provided by the MNRF (MNR 2000, MNRF 2015). There are several categories and specific types of designated SWH. These various SWH types each have generally recognized associations with specific ELC community types, indicator species, and other specified criteria (often related to patch size). The determination of SWH habitat is ultimately based on direct evidence of presence of the class of wildlife in question.

The Deciduous Forest (FOD) community types that occupy almost the entirety of the Gilwood Property (see Section 4.1.1) can generally support a number of SWH functions, as follows:

- Seasonal Concentration Areas (four categories of possible relevance to FOD),
- Rare Vegetation Communities (one category of possible relevance to FOD i.e., old growth forest),
- *Habitat for SOCC* (one category of possible relevance)
- Animal Movement Corridors (one category of possible relevance), and
- Specialized Habitat for Wildlife (five categories of possible relevance to FOD).

The characteristics (age, tree species types, canopy configuration, etc.) of the forest cover within and around the proposed lots, and the wildlife species that have been recorded within or near the Property, have been reviewed in context of the specifications for each of these SWH functions. In consideration of this information and various defining criteria, the Gilwood Property has the potential to support the following specific SWH functions;

- area-sensitive bird breeding habitat,
- habitat for Special Concern and rare wildlife species, and
- seeps and springs.

In addition, a remnant stone foundation that is located on the eastern edge of proposed Lot 5 (see Figure 3) is also considered herein to have potential SWH function as a snake hibernaculum site.

Each of these candidate SWH functions is discussed below.

4.8.1 Area-Sensitive Bird Breeding Habitat

The blocks of forest that overlap the Property exhibit dimensions such that the majority of woodland within the confines of the Property, and the newly proposed lot, does NOT meet the specific SWH criterion for forest interior habitat (i.e., >200 m from forest edges).

The forest cover within the proposed lots has exposed edges on several sides, and technically does not meet the interior forest SWH criterion. Forest cover within the area of the proposed lots is also generally not fully mature, which is a secondary defining characteristic of interior forest. During breeding bird surveillance of the Property, the presence of only two of the listed indicator species was evidenced immediately within the Gilwood Property. This consisted of limited evidence of possible breeding of the Ovenbird and the Red-breasted Nuthatch within or near the proposed lots. The criterion for this form of SWH is the confirmed nesting presence of three of the indicator species. Overall, this form of SWH is not considered to be present within the proposed new lots, but it may be supported in a very limited area in the northeast corner of the retained parcel.

4.8.2 Special Concern and Rare Wildlife Species

As discussed in Section 4.7, there is only one species Provincially designated as *Special Concern* and/or with a Provincial Rank of S3 that is confirmed as being present within the Property. The Eastern Wood-pewee was observed within or near the area of the proposed lots. This species was present in very low abundance and there was no evidence to confirm nesting activity within the Property, and specifically within the proposed lots. The Eastern Wood-pewee is not considered to be present within the area of the proposed lots to an extent that consideration of this specific category of SWH might be warranted. Regardless, mitigation measures are provided to mitigate any risk of impact to any individual of this or other bird species that might nest in the area (see Section 6.3).

4.8.3 Seeps and Springs

Three locations with groundwater seeps were observed within the area of the retained parcel (see Figure 3), and two of the relevant wildlife species (i.e., White-tailed Deer, Ruffed Grouse) have been observed within or near the Property. The seeps are all located below a discernable plateau edge that runs along a southeast-to-northwest diagonal through the retained parcel. It is conservatively assumed that the portion of the retained parcel below the plateau supports seep-associated SWH function to some extent.

4.8.4 Snake Hibernaculum

A remnant foundation of an apparent out-building is located along eastern boundary of Lot 5. The foundation is constructed of large stones and measures approximately 12 m by 8 m, extending about 4-5 meters into Lot 5. Photos of this structure are provided in Appendix C.

Inspection of the foundation has revealed that there is about 0.5 m of soil piled against the outer face of the stone walls, while the inner face has 10-15 cm of soil at its base. It does not appear that the structure extends significantly below frost-line. The soil surface is tight to the wall faces and there are no obvious apertures that might serve as access points for snakes.

The foundation was examined during 2021 and again in April 2022 during warm (~16 C) sunny conditions. No evidence of snake presence in association with this feature was observed during surveillance. However, a single specimen of Eastern Gartersnake was observed within 100 m of the foundation in April 2022.

Overall, the available information does not indicate that the foundation is serving as a snake hibernaculum site. However, the limited presence of snakes has been confirmed in proximity to the feature, and it is identified herein as a candidate SWH element that may require additional investigation later in the planning process.

5.0 ANALYSIS OF POTENTIAL IMPACTS

The current proposal for the Gilwood Property calls for the creation of five new lots for the eventual establishment of a single-family residences and associated infrastructure. Detailed plans for the residential development have not been prepared at this time, but it can be conservatively assumed that site alteration of a significant portion of each new lot would be required to facilitate such development.

In general consideration of eventual development within the new lots, and without accounting for any planning adjustments or other mitigating measures, an initial high-level assessment identifies several potential natural heritage implications, as follows;

- direct loss (up to 0.5 ha) or impairment of forest communities and their ecological functions, including area mapped as Significant Woodlands,
- possible impacts on the watercourse and wetland that lie partly within the area of the proposed new lots,
- possible direct harm or indirect disturbance of two Priority Species that have been observed within or near the proposed lots, and
- possible impairment of SWH function associated with the Property.

The following analysis further examines the potential impacts listed above. For each of the specific natural features of concern, the likelihood and significance of adverse effects due to potential development of the Property are qualitatively assessed. The assessed potential for adverse effects is based in part on the characteristics and functions of the features themselves. The assessment considers various aspects of potential future development following severance, including the extent of site alteration and various conditions that might be encountered within the Property both during and after construction. A conceptual site plan has been developed (see Appendix B), illustrating probable lot layouts and general areas of disturbance.

Conclusions and recommendations drawn from this analysis, including mitigation recommendations, are provided in Section 6.

5.1 Priority Species

In summary, there are a total of 23 Priority Species (*i.e.*, SOCC or SAR) on recent record in the general vicinity of the Gilwood Property. The Property generally does not exhibit the characteristics or specific habitat elements that would support local populations of most of the Priority Species that have been observed in the area. When considering habitat limitations and the findings of direct surveillance of the Property, only the Eastern Wood-pewee and Wood Thrush have some reasonable potential to be present in or near the proposed new lots where they might be subject to direct or indirect impacts of development.

The Eastern Wood-pewee was observed in very limited abundance and there is no evidence to confirm use of the area of the proposed lots for breeding purposes. It is still possible that nesting may occur in the area of the lots. It is also possible that Wood Thrush may nest in or around the proposed new lots. The Wood Thrush was not observed during surveillance of the Property, but its presence in the area around the Property is indicated in existing databases (OBBA, NHIC). For both species, the potential for direct impacts on adult birds or nests within the ~2 ha combined area of the new lots is inherently limited in terms of frequency and numbers affected. Any such impacts would not be meaningful from a population perspective, either regional or local. Overall, the risk associated with potential impacts to these Priority Species is considered to be low, and mitigation measures are available to further reduce the low level of risk (see Section 6.3).

Black Ash are also present within the Property. Their distribution is confined to the wetland area at the back of proposed Lot 2. The site plan confines development to portions of the proposed lots that are set-back a minimum of 15 m from the wetland. There is no expectation of impacts on the Black Ash that are found within the wetland.

Otherwise, there is no expectation of meaningful presence of any Priority Species within the Gilwood Property, and thus there is effectively no risk of adverse effects on such species.

5.2 Significant Wildlife Habitat

Surveillance of the Property for potential SWH (see Section 4.8), indicates that there are four candidate SWH categories that may be supported to some extent within the Property. These SWH functions are associated almost entirely with the retained parcel, and there are no confirmed SWH functions associated with the area of the proposed lots. As a result, no direct impacts on SWH functions are expected.

In regard to the seeps that have been observed within the retained parcel, there is a theoretical potential for adverse effects of there is any substantial impairment of the groundwater sources of these seeps. Theoretically, significant land alteration over a large portion of the source recharge zone could ultimately affect the volume or duration of groundwater discharge at the seeps. There is no expectation that single-family residential development in limited portions of the proposed lots would substantially alter groundwater infiltration or movement patterns such that the seepage sources would be negatively affected. Despite the low risk, there are general recommendations that serve to further reduce the already minimal risk (see Section 6.3).

5.3 Wetlands

The small wetland feature within the Gilwood Property is located within the rear portion of proposed Lot 2. The conceptual layout for lot 2 (see Appendix B) has been developed with a 15 m setback from the wetland, preventing any direct impacts as a result of lot development.

The hydrological balance of the wetland is maintained in part by the surface flow of the small watercourse, and in part by groundwater discharge. There is no evidence that the portion of the proposed lots that could be altered for development purposes is the origin of significant hydrological inputs to the wetland feature. The risk of indirect impacts on the wetland as a result of impairment of hydrological balance is considered to be very low.

Overall, there is no expectation of any direct or indirect impacts of development within the proposed lots on the wetland feature or its functions. Measures are available to further mitigate the low risk (see Section 6.3).

5.4 Watercourse

The intermittent watercourse that traverses the Property is a first order watercourse exhibiting intermittent flow. The conceptual layout for the proposed lots (see Appendix B) maintains a 15 m setback from the wetland within the Property. This translates to a set-back from the watercourse itself in the range of 15 to almost 30 m. For the Gilwood Property, a 15-m set-back from the wetland is deemed to be sufficient to prevent any direct measurable impacts on the watercourse as a result of lot development.

The watercourse is sourced in part from runoff feeding in from Gilwood Park Drive, and also from runoff originating within the Property. The general nature of single-family residential development is such that the volume and duration of discharges from a given lot are not expected to be subject to significant change. With appropriate drainage and stormwater management planning, the eventual development of the proposed lots can occur without adversely affecting flow patterns in the watercourse. The preservation of flow regimes confers protection of any ecological function associated with the watercourse, including fish habitat functions. Recommendations for protection of flow are provided in Section 6.3.

5.5 Significant Woodlands

The Provincial Policy Statement (PPS) defines significant woodland as "an area which is ecologically important in terms of features such as species composition, age of trees and stand history; functionally important due to its contribution to the broader landscape because of its location, size or due to the amount of forest cover in the planning area; or economically important due to site quality, species composition, or past management history". Regional assessments are undertaken by various agencies using criteria derived from this general definition to identify woodland areas for initial designation as "significant". The Natural Heritage Reference Manual (MNR, 2010) provides detailed recommendations for criteria and standards to be used in the assessment of woodland significance.

The current assessment of potential impacts on the woodlands found within the Gilwood Property is conducted in consideration of several of the core functional categories identified in the MNR's Natural Heritage Reference Manual. These categories overlap

with the stated criteria for designation of "Significance" in the PPS and the County OP. This includes woodland size, forest cover characteristics, the presence of SAR or SOCC, ecological functions and linkages, and water protection functions.

5.5.1 Woodland Size

For the purpose of this EIS, it is not possible to make firm determinations of the implications of any development-related woodland loss in regard to size. Only general statements of the magnitude of loss can be made.

The forest cover within the Gilwood Property is part of a larger, more-or-less continuous block of Significant Woodland that is bounded by Gilwood Park Drive and Sandy Bay Road. The larger block measures about 30, and it is effectively contiguous with a woodland block of almost 300 ha that extends eastward from the Property. The forest cover within the entire Gilwood Property represents less than 2% of this larger Significant Woodland area that envelopes the Property. The proposed lots themselves have an area of almost 2 ha, and the conceptual lot layout effectively preserves about half of the wooded area within the lots. The implications of the possible loss of up to 1 ha of forest cover can be considered in a relative context. This would represent about 3% of the total existing forest cover bounded by Gilwood Park Drive, and less than 0.5% of the larger continuous area of Significant Woodland that overlaps the Property. Reductions of this magnitude would not have substantial implications in regard to woodland size as a key determinant of Significance.

As a general guiding principle, this EIS adopts the premise that any reduction of total forest cover (Significant Woodlands or otherwise), should be avoided if feasible, regardless of any considerations of size-related criteria. Mitigation recommendations are provided in Section 6.3 which reflect this premise. Notwithstanding this general principle, the loss of 1 ha or less of woodlands within the Property will not adversely impact the Significant Woodland areas within and around the Property in terms of size.

5.5.2 Forest Stand Characteristics

The forested areas throughout the Gilwood Property are comprised of early to midsuccessional forest cover, with a modest diversity of tree species in assemblages that are typical of the region. Through most of the wooded portions of the Property, the forest communities exhibit modest development of structural layering.

Overall, the available information does not indicate any uncommon or highly valued characteristics of the forest stands within or near the proposed lots. Any loss or impairment of any of the forest cover would not translate to loss or impairment of forests with such characteristics.

5.5.3 Ecological Characteristics

All of the species of plants and animals that have been observed within and around the Property's forest communities are relatively common to the region and the Province, and many are typical of forests influenced by some level of human disturbance. Almost al of these species are not considered to be particularly sensitive or of conservation concern. The available information does not indicate that the presence of Priority Species would be a major contributing factor to a designation as *Significant* of the forested areas within the Gilwood Property. Loss or impairment of forest cover within the lots would not have meaningful implications in regard to SOCC or SAR. The only possible exception relates to the limited presence of Easter Wood-pewee and Wood Thrush, both designated as an SOCC. As discussed in Section 5.1, eventual development of the Property is not expected to negatively impact the local populations of these species.

General ecological linkage functions are also a consideration in the assessment of Significant Woodlands. The woodland habitat within the Property does likely facilitate some level of ecological connectivity within the larger Significant Woodland block that overlaps the Property. However, there is no evidence indicating that the Property lies within established and/or significant wildlife corridors. The proposed lots represent a small fraction of total woodland area, and occupy the outer margins of the larger woodland block. The area within the lots expected to play only a limited role in whatever linkage function is attributable to the wooded area that overlaps the Property.

Overall, the Significant Woodland areas within the Property do provide some ecological function within the local landscape. As site alteration is to be limited to a relatively small area, and woodlands in this area do not appear to contribute significantly to local linkage functions, the risk of loss or impairment of such functions is considered to be low.

5.5.4 Water Protection

Forest cover generally leads to improved quality of runoff (e.g. reduced erosion and sediment loads, reduced thermal loading), which can have a beneficial effect on downgradient features. The Gilwood Property envelops a small watercourse that flows through the wooded areas within the confines of the Property. There is no evidence to indicate that the area within the lots is a source of significant hydrological inputs to the watercourse. The total wooded area within the proposed lots is also relatively small (~2 ha) and its water protection function is also limited to occasional periods when it might actually contribute slightly to the flow in the intermittent watercourse. Overall, the water protection function that might be served by the forested areas within the Property is not considered to be significant.

5.5.5 Woodlands Summary

The deciduous forest communities within the Property are expected to serve and/or support various ecological functions, but analysis indicates that these functions would not

be adversely affected by development within the proposed lots. In consideration of size alone, the maximum possible loss of ~ 1 ha (or less) would not constitute a meaningful reduction of the larger block of woodland that overlaps the Property. Overall, the proposed severance is not expected to adversely affect the overall integrity and function of Significant Woodlands within and surrounding the Property. Various mitigation measures are provided in Section 6.3 which would further reduce the already minimal risk of adverse effects on Significant Woodlands or their functions.

6.0 CONCLUSIONS AND RECOMMENDATIONS

6.1 Summary of Existing Conditions

Almost the entirety of the Gilwood Property is occupied by deciduous forest. These forests are mid-aged with modest structural development, and support moderately diverse assemblages of fauna that are common and typical of the region. These wildlife species are from secure populations and almost all are not considered to be of conservation concern. Two Species of Conservation Concern (SOCC) were encountered within the Property, and there is no expectation of meaningful presence of other Priority Species within the Property. There are three possible SWH functions which are associated with the retained parcel. Otherwise, the forest communities within the Property do not support species or functions which would be considered as sensitive or as conservation priorities.

There is a small watercourse and wetland feature found within the Property. The watercourse is a first order watercourse with intermittent flow, and is assumed to function as indirect fish habitat. The wetland is small (<0.2 ha) and its ecological function is limited by both size and an absence of persistent standing water.

6.2 Summary of Potential Impacts

An understanding of the risk of potential impacts potentially associated with the proposed severance of the Gilwood Property is derived in part from the analysis presented in Section 5. The likelihood and significance of each category of potential impact are relatively ranked as either low, medium or high. The likelihood and significance of any possible impacts of proposed development are dependent on the natural heritage characteristics of the Property and also the specific aspects of the proposed development. For each environmental feature of interest, the overall risk is a function of both *likelihood* and *significance*.

Priority Species

Based on information obtained and reviewed in this EIS, there is a very low likelihood of occurrence of SAR or SOCC within the Property in meaningful number, for meaningful duration, or for critical aspects of their life cycle. The only potential presence of Priority Species that warrants some consideration is the presence of the Eastern Wood-pewee and Wood Thrush in forest communities within or adjacent to the proposed lots. The risk of loss or disturbance of these species is deemed to be low, and any potential impacts would not have significant implications in context of the local population of this species or in regard to the functional integrity of the local Natural Heritage System.

Significant Wildlife Habitat

There is only one instance of confirmed characteristics that could support SWH function, associated with the seepage areas within the retained parcel The proposed lots do not

overlap with this area, and there is no significant functional connectivity between the lots and the seepage features in question. The overall risk of the proposed severance in regard to this SWH element is deemed to be very low.

Wetlands

The small wetland feature located within the rear of proposed Lot 2 is sharply separated from adjacent upland area within the lot and does not appear to have any meaningful hydrological connectivity to uplands within Lot 2 or other lots. With the establishment of a set-back, there is no expectation of any direct or indirect impacts of development within the lots on the wetland feature or its functions.

Significant Woodlands

The Property encompasses about 4 ha of woodlands that are broadly considered to be Significant Woodlands, including almost the entirety of each the proposed new lots. Eventual residential development plans may require alteration of a limited area (1 ha or less) of these woodlands. This is not anticipated to have meaningful adverse effect on the overall integrity and function of Significant Woodlands within and surrounding the Property.

6.3 Mitigation and Enhancement Recommendations

Regardless of the overall low level of risk, there should be efforts to further mitigate the risk of any impacts potentially associated with proposed development of the Property. Recommendations are provided herein to avoid, limit or otherwise mitigate the potential impacts that have been identified.

6.3.1 Priority Species

Site monitoring has revealed the potential presence of two Priority Species within or in close proximity to areas of future development within the proposed lots. Eastern Woodpewee and Wood Thrush may be present within or near forest communities that are within the lots. The removal of some areas of tree cover within the lot could directly affect individual nests of Eastern Wood-pewee or Wood Thrush.

For the eventual residential development within the lots, development of a Tree Preservation Plan is recommended to reduce the extent of potential tree removal, and thus lower the risk of adverse effects on the Eastern Wood-pewee and Wood Thrush, or other nesting woodland birds.

To reduce the risk of impacts on the Wood-pewee and Thrush, or any other breeding birds which would be subject to prohibitions of the Migratory Bird Convention Act, any

clearing of forested areas should be timed to avoid the active bird nesting period (i.e., from May to August, inclusive).

6.3.2 Woodlands

As noted in Section 5.4, the potential loss or impairment of woodlands within the Gilwood Property is not expected to result in meaningful loss of ecological function at the local or regional level. Regardless of functional implications, the loss or impairment of any woodland should be minimized simply owing to the fact that there is a general absence of woodlands in the region and the Province, and any further reductions exacerbate this situation. Accordingly, the Gilwood Property should eventually be developed with considerations to minimize loss of tree cover within the Property. In this effort, it is recommended that the eventual lot layouts allow for meaningful retention of existing tree cover within each lot. Assuming a total combined area of about 2 ha, it is recommended that a minimum total area of 0.5 ha of retained forest cover within the 5 new lots be considered as an objective. A Tree Preservation Plan (TPP) should be developed in advance of eventual development to specify tree retention objectives.

Aside from measures related to building envelope size and position, there are various standard measures that should be adopted at the time of construction to protect trees and forest cover that are to be retained. This includes installation of protective barriers and management of construction traffic to avoid inadvertent damage to trees or their root systems. A TPP should be developed to include an implementation plan for these and other relevant measures.

Any measures aimed a tree preservation will also serve to mitigate any of the identified risks to Priority Species, SWH, watercourses or wetlands. As such, a TPP should be a high priority in the planning for eventual development of the Gilwood Property.

6.3.3 Significant Wildlife Habitat

There are several mitigation measures that can be implemented to reduce the potential for adverse effects on the minor seeps that are found in the retained parcel. To reduce the risk of disruption or impairment of groundwater sources, the mitigation measures include the following;

- direct residential downspouts onto lawns or other permeable surfaces, and avoid direct connection to artificial stormwater conveyance infrastructure,
- maximize the incorporation of vegetated swales and ditches in SWM plans, and minimize paved curbs and drains, and
- maximize the use of permeable paver materials where appropriate and feasible.

In addition to these measures to prevent effects on seepage, avoid any aspect of development (e.g. fencing) that may restrict access by wildlife to the area where seeps are located.

The remnant stone foundation that extends into the east edge of proposed Lot 5 has been assessed and does not appear to support SWH function as a snake hibernaculum site. As a precaution, advancement of planning for the Gilwood Property should give consideration to the potential for this SWH function, as warranted. If the old stone building foundation partly within Lot 5 is to be removed, the timing of that removal should avoid the period of late fall to early spring when hibernating snakes may be present. Also, any of the removed stone materials can be used to create new hibernacula structures in the retained parcel.

6.3.4 Watercourse

Conservatively, a 30-m naturalized setback is desirable for any watercourse to optimize its ecological function. For the Gilwood Property, a 15-m set-back from the wetland is deemed to be sufficient to subsequently prevent any direct measurable impacts on the watercourse as a result of lot development. However, advancement of plans for the Property should consider all opportunities to avoid or minimize disturbance within 30 m of the watercourse (see Figure 3 for approximate illustration of a 30-m setback).

An Erosion and Sediment Control (ESC) Program should be developed and implemented as a standard measure for the construction phase to mitigate the potential for adverse effects on the watercourse and the wetland feature within the Gilwood property.

The development of a stormwater management (SWM) plan in later stages of planning and development should give consideration to measures to ensure protection of the watercourse. Low Impact Development (LID) controls should be considered and included in the SWM plan to the extent feasible.

6.3.5 Restoration and Enhancement

There are various invasive species present within the Gilwood Property, particularly in or near proposed Lot 4. The invasive species in this area include substantial patches of several species that are considered highly invasive and which generally warrant management efforts (e.g. Japanese Knotweed, Lily-of-the-valley, and Dog-strangling Vine). Efforts to control or remove these species would be beneficial.

6.4 **Policy Interpretation**

The Provincial Policy Statement (PPS) serves as the foundation for the various policies contained in the County and Municipal OPs, including those that are intended to protect

and maintain the natural environment and its functions. The following summaries address the PPS and OP natural heritage policy elements that are of relevance to the Property.

Significant Woodlands

No development or site alteration may occur within Significant Woodlands or their adjacent lands (within 120 m) unless it has been demonstrated through an EIS that there will be no negative impacts on the natural features or their ecological functions. In addition, fragmentation of significant woodlands is generally discouraged.

Eventual development within the proposed new lots will result in some loss or impairment of existing woodland that is part of the area mapped as Significant Woodland. The total area of affected woodland is assumed to be about 1 ha. This EIS concludes that development will not fragment or otherwise result in adverse impacts on Significant Woodlands as a functional component of the NHS that overlaps the Property and surrounding lands.

Habitat of Threatened/Endangered Species

The PPS states that no development or site alteration will be permitted within the habitat of Threatened or Endangered species except in accordance with provincial and federal requirements. No development or site alteration will be permitted within the adjacent lands (120 m) to these areas unless it has been demonstrated through an EIS that there will be no negative impacts on the natural features or their ecological functions.

There is no current evidence of meaningful presence of provincially *Threatened* or *Endangered* Species or their habitat within the Gilwood Property, and thus development will not have negative impacts on any such species.

Significant Wildlife Habitat

In the PPS, development and site alteration is not permitted within Significant Wildlife Habitat (SWH) and adjacent lands (120 m) unless it has been demonstrated through an EIS that there will be no negative impacts on the natural features or their ecological functions.

The EIS has identified the presence of potential SWH function associated with the retained parcel. There is no expectation that development within the proposed lots will have any direct or indirect impacts on the retained parcel or the habitat functions therein. No impacts on SWH function are expected.

Fish Habitat

The PPS states that development and site alteration are not permitted in Fish Habitat except in accordance with relevant provincial and federal requirements. No development

Ref # 21-18.2 April 2022 will be permitted within 30 m of the banks of a stream, river, or lake unless an EIS, or the Conservation Authority, concludes setbacks may be reduced.

The small watercourse that traverses the property is an intermittent first order watercourse that is assumed to function as indirect fish habitat. Development will not occur within 15 m of the watercourse, and there is no evidence of significant hydrological connectivity between the area of future development and the watercourse. There is no expectation that the creation of the 5 new lots will have any effect on possible fish habitat function.

Significant Coastal Wetlands

The PPS states that development and site alteration shall not be permitted in Significant Coastal Wetlands unless it has been demonstrated through an EIS that there will be no negative impacts on the wetlands or their ecological functions.

By PPS criteria, the small wetland within the Gilwood Property is considered to be a coastal wetland (i.e., it is within 2 km of the 100-yr floodline of Georgian Bay and is connected to the Bay by a watercourse). The wetland has not been evaluated by the MNRF or otherwise formally identified as Significant. In consideration of the key evaluation variables of the Ontario Wetland Evaluation System (OWES, MNRF 2014), the wetland within the Gilwood Property does not exhibit characteristics that would warrant designation as Significant.

Regardless of significance status, development is not proposed to occur within the wetland, and the EIS has determined that the creation of the lots that overlap the wetland and its adjacent lands can occur without any adverse effects on the wetland.

Natural Heritage System (NHS)

The PPS states that diversity and connectivity of natural features in an area, and the longterm ecological function and biodiversity of the NHS, should be maintained, restored or, where possible, improved, recognizing linkages between and among natural heritage features and areas, surface water features and ground water features.

The Gilwood Property encompasses woodlands that facilitate a limited level of ecological connectivity in the area around the Property. The proposed severance of the Gilwood Property is not expected to create development opportunities that would result in any meaningful loss or impairment of ecological or hydrological connectivity, or the overall integrity of the NHS.

Summary

Overall, the proposed severance of the Gilwood Property meets policy requirements and there is no expectation of any negative impacts on several specific features of interest or the NHS that they comprise.

7.0 REFERENCES

- Azimuth Environmental Consulting Inc.. 2003. Environmental Impact Study Gilwood Bay Development, Phase 4. Part Lots 14 and 15, Concession 3, Town of Penetanguishene, County of Simcoe. Prepared for R.J. Robinson and Associates Inc. Report # AEC 02-184.
- Bird Studies Canada (BSC), Environment Canada's Canadian Wildlife Service, Ontario Nature, Ontario Field Ornithologists and Ontario Ministry of Natural Resources. 2021. Ontario Breeding Bird Atlas Database. Data accessed from NatureCounts, a node of the Avian Knowledge Network, Bird Studies Canada. Available at: http://www.naturecounts.ca.
- Bird Studies Canada (BSC). 2003. The Marsh Monitoring Program Training Kit and Instructions for Surveying Marsh Birds, Amphibians, and Their Habitats. Revised 2003.
- Cadman, M.D., D.A. Sutherland, G.G Beck, D. Lepage, and A.R. Couturier (eds.). 2007. Atlas of the Breeding Birds of Ontario, 2001 - 2005. Bird Studies Canada, Environment Canada, Ontario Field Ornithologists, Ontario Ministry of Natural Resources, and Ontario Nature. Toronto, ON.
- County of Simcoe Geographic Information Systems (GIS) website (https://opengis.simcoe.ca/public/). Last accessed 30 Oct 2021.
- Hoffman, D.W, R.E. Wicklund and N.R. Richards. 1962. Soil Survey of Grey County. Report No. 29 of the Ontario Soil Survey.
- Lee, H.T., W.D. Bakowsky, J. Riley, J. Bowles, M. Puddister, P. Uhlig and S. McMurray. 1998. Ecological Land Classification for Southern Ontario: First Approximation and its Application. Ontario Ministry of Natural Resources, Southcentral Science Section, Science Development and Transfer Branch. SCSS Field Guide FG-02.
- Morris, Neil (Consulting Ecologist). Environmental Impact Study Addendum Gilwood Property. Letter report to Mr. Martin Kiener, Hansa Financial and Corporate Management Inc. 08 July 2020.
- Natural Heritage Information Centre (NHIC). 2021. Online Element Occurrence Database at http://nhic.mnr.gov.on.ca/nhic.cfm. Last accessed 19 July 2021.
- Ontario Ministry of Natural Resources (MNR). 2010. Natural Heritage Reference Manual for Natural Heritage Policies of the Provincial Policy Statement, 2005. Second Edition. Toronto: Queen's Printer for Ontario. 248 pp. March 2010.
- Ontario Ministry of the Environment, Conservation and Parks (MECP). 2019. DRAFT Client's Guide to Preliminary Screening for Species at Risk. May 2019.

- Ontario Ministry of Natural Resources and Forestry (MNRF). 2014. Ontario Wetland Evaluation System (OWES) - Southern Manual. 3rd Edition, Version 3.3. Queen's Printer for Ontario. August 2014.
- Ontario Ministry of Natural Resources and Forestry (MNRF). 2015a. Significant Wildlife Habitat Criteria Schedules for Ecoregion 6E. Queen's Printer for Ontario. 38 pp. January 2015.
- Ontario Ministry of Natural Resources and Forestry (MNRF). 2015b. Significant Wildlife Habitat Mitigation Support Tool - Version 2014. Queen's Printer for Ontario. 533 pp. March 2015.



Table 1: Summary of Woodland Community Characteristics

					e Size (E		
	W	Woody Vegetation Characterist	ics	Distribution ⁴			
Community Type ¹	Woody Cover ²	Composition ³	Age and Structure	<15 cm	15 to 30 cm	>30 cm	Summary of Functions ⁵
The second secon	3010.		, .go aa oao.ao	10 0111			,
Dry-Fresh Poplar			Slightly mixed age,				Modest diversity and abundance of
Deciduous Forest			limited structural				relatively common species. Possible
(FOD3-1)	90%	Aspen>Birch>Sugar Maple	layering	50%	40%	10%	presence of Eastern Wood-pewee (SOCC)
							Modest diversity and abundance of
							relatively common species. Possible
Dry Fresh Sugar			Mixed age, relatively				presence of Eastern Wood-pewee (SOCC).
Maple Deciduous			young, moderate				Confirmed presence of groundwater
Forest (FOD5)	95%	Sugar Maple>>White Ash>Basswood	structural layering	30%	55%	15%	seepage areas (candidate SWH)
,		3 1	, , ,				, ,
							Modest diversity and abundance of
							relatively common species. Possible
Fresh-Moist Sugar			Mixed age, relatively				presence of Eastern Wood-pewee (SOCC).
Maple Deciduous	/		young, moderate				Confrimed presence of groundwater
Forest (FOD6)	95%	Sugar Maple>Aspen>Red Maple	structural layering	40%	50%	10%	seepage areas (candidate SWH)
Fresh-Moist Black Walnut Lowland			Mixed age, relatively				
Deciduous Forest			young, moderate				Modest habitat function. Possible
(FOD7-4)	95%	Black Walnut>Sugar Maple>Basswood	structural layering	40%	40%	20%	presence of Eastern Wood-pewee (SOCC).
Fresh-Moist Oak	30 70	Black Walliat Cagai Maple Basswood	on dotarar layering	4070	4070	2070	presence of Eastern Wood pewee (0000).
Sugar Maple			Mixed age, relatively				Modest diversity and abundance of
Deciduous Forest			young, moderate				relatively common species. Possible
(FOD9-1)	95%	Red Oak>Sugar Maple>Aspen	structural layering	30%	50%	20%	presence of Eastern Wood-pewee (SOCC)
Cultural Woodland			Young, even-aged, no				Minimal habitat function. High abundance
(CUW)	50%	White Ash>Walnut=Sugar Maple	structure	70%	25%	5%	of non-native species.

^{1 -} Community type as determined through ELC following Lee et al., 1998.

^{2 -} estimate of average absolute cover of upper layer, as per Lee et al. 1998

^{3 -} estimate of relative abundance of woody species, as per Lee et al., 1998

^{4 -} estimated percentage of trees in the noted range of diameter at breast height (DBH)

^{5 -} SOCC = Species of Conservation Concern, SWH = Significant Wildlife Habitat

Table 2: Plant Species Observed at the Gilwood Property

		Drovincial			
		Provincial Status	Native ve Nee	Coefficient of	Wetness
Common Name	Scientific Name	(S-RANK) ¹	Native vs Non- Native Status	Conservatism ²	Coefficient ²
Alternate-leaved Dogwood	Cornus alternafolia	S5	Native	6	3
American Basswood	Tilia americana	S5	Native	4	3
American Beech	Fagus grandifolia	S4	Native	6	3
Balsam Poplar	Populus balsamifera	S5	Native	4	-3
Bitter Dock*	Rumex obtusifolius	NA	Non-native	NA	-3 -3
Black Ash		S4	Native	NA 7	-s -3
Black Locust*	Fraxinus nigra	NA	Non-native	/ NA	-ა 3
Black Medic	Robinia pseudoacacia	NA NA	Non-native	NA NA	3
	Medicago lupulina Rubus occidentalis	S5	Non-native Native	NA 2	5 5
Black Raspberry Black Walnut		S5 S4	Native	2 5	3
	Juglans nigra Silene cucubalus	NA	Non-native	NA	5 5
Bladder Campion					5 5
Blue Cohosh	Caulophyllum thalictroides	S5	Native	5	
Calico Aster	Symphyotrichum lateriflorum	S5	Native	3	0
Canada Anemone	Aneomone canadensis	S5	Native	3	-3
Canada Goldenrod	Solidago canadensis	S5	Native	1	3
Canada Mayflower	Maianthemum canadense	S5	Native	5	0
Catnip	Nepeta cataria	NA	Non-native	NA	3
Celandine*	Chelidonium majus	NA	Non-native	NA	5
Chicory	Chicorium intybus	NA	Non-native	NA	5
Choke Cherry	Prunus virginiana	S5	Native	2	3
Climbing Nightshade	Solanum dulcamara	NA	Non-native	NA	0
Coltsfoot	Tussilago farfara	NA	Non-native	NA	3
Common Buttercup	Ranunculus acris	NA	Non-native	NA	0
Common Cinquefoil	Potentilla simplex	S5	Native	3	3
Common Dandelion	Taraxacum officinale	NA	Non-native	NA	3
Common Elderberry	Sambucus nigra	S5	Native	5	-3
Common Milkweed	Asclepias syriaca	S5	Native	0	5
Common Mullein*	Verbascum thapsis	NA	Non-native	NA	5
Common Plantain	Plantago major	NA	Non-native	NA	3
Common Ragweed	Ambrosia artemisiifolia	S5	Native	0	3
Common Scouring Rush	Equisetum hyemale	S5	Native	2	-2
Common Strawberry	Fragaria virginiana	S5	Native	2	3
Common Yarrow	Achillea millefolium	NA	Non-native	NA	3
Dog Violet	Viola conspersa	S5	Native	3	0
Dog-strangling vine*	Vincetoxicum nigrum	NA	Non-native	NA	5
Domestic Apple	Malus pumila	NA	Non-native	NA	5
Eastern White Cedar	Thuja occidentalis	S5	Native	4	-3
Enchanter's Nightshade	Circaea lutetiana ssp. canadensis	S5	Native	2	3
European Buckthorn	Rhamnus cathartica	NA	Non-native	NA	0
European Vervain	Verbena officinalis	NA	Non-native	NA	3
False Solomon's-seal	Maianthemum racemosum	S5	Native	4	3
Field Horsetail	Equisetum arvense	S5	Native	0	0
Flat-topped White Aster	Doellingeria umbellata	S5	Native	6	-3
Garlic Mustard*	Alliaria petiolata	NA	Non-native	NA	0
Green Ash	Fraxinus pennsylvanica	S4	Native	3	-3
Herb-Robert	Geranium robertianum	S5	Native	2	3
Hog-Peanut	Amphicarpaea bracteata	S5	Native	4	0
Ironwood	Ostrya virginiana	S5	Native	4	3
Jack-in-the-pulpit	Arisaema triphyllum	S5	Native	5	-3
Japanese Knotweed	Reynoutria japonica	NA	Non-native	NA	3
Lamb's Quarter*	Chenopodium album	NA	Non-native	NA	3
Lance-leaved Goldenrod	Euthamia graminifolia	S5	Native	2	Ö
Large-leaved Aster	Eurybia macrophylla	S5	Native	5	5
Large-tooth Aspen	Populus grandidentata	S5	Native	5	5

Table 2: Plant Species Observed at the Gilwood Property

		Provincial			
		Status	Native vs Non-	Coefficient of	Wetness
Common Name	Scientific Name	(S-RANK) ¹	Native Status	Conservatism ²	Coefficient ²
Lily-of-the-valley*	Convallaria majalis	NA	Non-native	NA	5
Marginal Wood Fern	Dryopteris marginalis	S5	Native	5	3
Meadow Horsetail	Equisetum pratense	S5	Native	8	-3
Ostrich Fern	Matteuccia struthiopteris	S5	Native	5	0
Oxeye Daisy*	Leucanthemum vulgare	NA	Non-native	NA	5
Partridge Berry	Mitchella repens	S5	Native	6	3
Poison Ivy	Toxicodendron radicans	S5	Native	2	0
Prickly Gooseberry	Ribes cynosbati	S5	Native	4	3
Red Baneberry	Actaea rubra	S5	Native	NA	3
Red Clover*	Trifolium pratense	NA	Non-native	NA	3
Red Maple	Acer rubrum	S5	Native	4	0
Red Oak	Quercus rubra	S5	Native	6	3
Red Trillium	Trillium erectum	S5	Native	6	3
Red-osier Dogwood	Cornus sericea	S5	Native	2	-3
Rough-fruited Cinquefoil	Potentilla recta	NA	Non-native	0	5
Rough-stemmed Goldenrod	Solidago rugosa	S5	Native	4	Ö
Round-leaved Dogwood	Cornus rugosa	S5	Native	6	5
Sarsaparilla	Aralia nudicaulis	S5	Native	4	3
Self-heal	Prunella vulgaris	NA NA	Non-native	NA	Ö
Sensitive Fern	Onoclea sensibilis	S5	Native	4	-3
Serviceberry	Amelanchier arborea	S5	Native	5	3
Silver Maple	Acer saccharuinum	S5	Native	5	-3
Small White Aster	Symphyotrichum lateriflorum	S5	Native	NA	-3
Smooth Blackberry	Rubus canadensis	S5	Native	2	-5 5
Solomon's-seal	Polygonatum biflorum	S4	Native	8	-3
Spinulose Wood Fern	Dryopteris carthusiana	S5	Native	5	-3 -3
Spotted Jewelweed	Impatiens capensis	S5	Native	4	-3 -3
Spreading Dogbane	Apocynum androsaemifolium	S5	Native	3	-3 5
Squawroot	Conopholis americana	S4	Native	9	5
Staghorn Sumac	Rhus typhina	S5	Native	1	3
Starflower	Lysimachia borealis	S5	Native	6	0
Starry False Solomon's-seal	Maianthemum stellatum	S5	Native	6	1
Sugar Maple	Acer saccharum	S5	Native	4	3
Swamp Aster	Symphyotrichum puniceum	S5	Native	6	-5
Tall Rattlesnakeroot	Nabalus altissimus	S5	Native	5	3
Trembling Aspen	Populus tremuloides	S5	Native	2	0
Tufted Vetch*	Vicia cracca	NA	Non-native	NA	5
Viper's Bugloss	Echium vulgare	NA NA	Non-native	NA NA	5
Virginia Creeper	Parthenocissus quinquefolia	S4	Native	6	5 3
Watercress*	Nasturtium officinale	NA	Non-native	NA	-5
White Ash	Fraxinus americana	S4	Native	4	3
White Asia	Geum canadense	S5	Native	3	0
White Baneberry	Actaea pachypoda	S5	Native	6	
White Birch	Betula papyrifera	S5	Native	2	5 3
White Elm	Ulmus americana	S5	Native	3	-3
		S5		6	
White Spruce White Trillium	Picea glauca	S5 S5	Native Native	5	3 3
White Vervain	Trillium grandiflorum Verbena urticifolia	S5 S5	Native Native	5 4	0
	Daucus carota			VA NA	
Wild Craps		NA SE	Non-native		5
Wild Grape	Vitis riparia	S5	Native	0	0
Wild Parsnip*	Pastinaca sativa	NA SE	Non-native	NA 2	3
Wild Raspberry	Rubus idaeus	S5	Native	2	5
Wood Sorrel	Oxalis montana	S5	Native	7	3
Woodland Agrimony	Agrimonia striata	S4	Native	3	3

Table 2: Plant Species Observed at the Gilwood Property

Common Name	Scientific Name	Provincial Status (S-RANK) ¹	Native vs Non- Native Status	Coefficient of Conservatism ²	Wetness Coefficient ²
Woodland Horsetail	Equisetum sylvaticum	S5	Native	7	-3
Woodland Strawberry	Fragaria vesca	S5	Native	4	3
Yellow Avens	Geum aleppicum	S5	Native	2	0
Yellow Birch	Betula alleghaniensis	S5	Native	6	0
Yellow Wood-sorrel	Oxalis europaea	NA	Non-native	NA	3

^{* -} species marked with an asterisk are considered by various sources to be invasive in Ontario

^{1.} Provincial Rank: S4 - Apparently Secure, S5 - Secure, NA = not applicable (non-native species)

^{2.} Coefficients as reported by Oldham et al., 1995

Table 3: Bird Species Observed at or near the Gilwood Property

		Year	and Locati	on ¹ of							
Species		Observation			Relative	Breeding Status		c	onservation S	Breeding Habitat	
Common name	Scientific name	2003	2019	2021	Abundance ²	Site ³	OBBA ⁴	SRANK ⁵	COSEWIC ⁶	COSSARO ⁷	Preference ⁸
American Crow	Corvus brachyrhynchos	AL	AL	WP	М	Possible	Confirmed	S5	-	-	general
American Goldfinch	Carduelis tristis	AL	AL			Possible	Confirmed	S5	-	-	general
American Redstart	Setophaga ruticilla	AL	AL	WP	L	Possible	Confirmed	S5	-	-	early succession
American Robin	Turdus migratorius	AL	AL/WP	WP	М	Confirmed	Confirmed	S5	-	-	general
American Woodcock	Scolopax minor	AL				Possible	Possible	S4	-	-	early succession
Barred Owl	Strix varia	AL				Possible	Probable	S5	-	-	forest
Black-capped Chickadee	Poecile atricapillus		AL	WP	Н	Confirmed	Confirmed	S5	-	-	general
Black-throated Blue Warbler	Setophaga caerulescens	AL				Possible	Probable	S5	-	-	forest (area -sensitive)
Black-throated Green Warbler	Setophaga virens	AL				Possible	Probable	S5	-	-	forest (area -sensitive)
Blue Jay	Cyanocitta cristata	AL	AL	WP	М	Probable	Probable	S5	_	_	forest
Broad-winged Hawk	Buteo platypterus	AL				Possible	Confirmed	S5	_	_	forest
Brown-headed Cowbird	Molothrus ater	AL				Possible	Confirmed	S4	_	_	general
Chestnut-sided Warbler	Setophaga pensylvanica	AL	AL			Possible	Probable	S5	_	_	early succession
Chipping Sparrow	Spizella passerina		AL			Probable	Confirmed	S5	_	_	general
Common Grackle	Quiscalus quiscula		AL/WP		L	Possible	Confirmed	S5	_	_	general
Common Raven	Corvus corax		AL			Possible	Probable	S5	_	_	forest
Common Yellowthroat	Geothlypis trichas	AL				Possible	Probable	S5	_	_	early succession or wetland
Downy Woodpecker	Picoides pubescens	AL	AL/WP	WP	L	Possible	Probable	S5	_	_	forest
Eastern Phoebe	Sayornis phoebe	AL			_	Possible	Confirmed	S5	_	_	general
Eastern Wood-pewee	Contopus virens	AL	AL	WP	1	Possible	Confirmed	S4	sc	sc	forest
Golden-crowned Kinglet	Regulus satrapa	'	AL		_	Possible	Possible	S5	_	_	forest
Great Crested Flycatcher	Myiarchus crinitus	AL	AL			Possible	Confirmed	S5	_	_	forest
Mourning Dove	Zenaida macroura	'\-	AL			Possible	Probable	S5	_	_	general
Mourning Warbler	Geothlypis philadelphia	AL	, <u> </u>			Possible	Confirmed	S4			forest
Northern Cardinal	Cardinalis cardinalis	AL		WP	1	Possible	Probable	S5	_	_	early succession
Northern Flicker	Colaptes auratus	'\-	AL	WP	<u> </u>	Confirmed	Confirmed	S4	_	_	general
Northern Oriole	Icterus galbula	AL	/\L	WP	_	Possible	Confirmed	S5	_	_	general
Ovenbird	Seiurus aurocapilla	AL	AL	AL	_	Probable	Probable	S4	_	_	forest (area -sensitive)
Pileated Woodpecker	Dryocopus pileatus	AL	/\L	WP	1	Possible	Probable	S5	_	_	forest
Red-bellied Woodpecker	Melanerpes carolinus	^L	AL	V V I	_	Possible	Probable	S4	_	_	forest
Red-breasted Nuthatch	Sitta canadensis		/L	WP		Probable	Probable	S5	_	_	forest (area -sensitive)
Red-eyed Vireo	Vireo olivaceus	AL	AL/WP	WP	M	Probable	Probable	S5	_	_	forest
Ruby-throated Hummingbird	Archilochus colubris	AL	AL/WI	V V I	IVI	Possible	Confirmed	S5	_	_	early succession
Ruffed Grouse	Bonasa umbellus	AL	\rac{1}{2}			Possible	Possible	S4	_	-	forest
	Melospiza melodia	\ \	AL	WP		Probable	Confirmed	S5	_	-	general
Song Sparrow	Catharus fuscescens	AL	ΛL	VVF	L	Possible	Probable		-	-	•
Veery	:	AL	٨١					S4	-	-	forest (area -sensitive)
Warbling Vireo White-breasted Nuthatch	Vireo gilvus Sitta carolinensis		AL	WP	,	Possible Possible	Probable Probable	S5 S5	-	-	early succession forest
			٨١	VVP					-	-	
Winter Wren	Troglodytes hiemalis		AL			Possible	Confirmed	S5	_	-	forest (area -sensitive)
Yellow Warbler	Setophaga petechia		AL AL	WP	,	Possible	Probable	S5	-	-	early succession
Yellow-bellied sapsucker	Sphyrapicus varius		AL			Probable	Confirmed	S5	-	-	forest (area -sensitive)
Yellow-billed Cuckoo	Coccyzus americanus			AL	,	Possible	Not reported	S4	-	-	early succession
Yellow-rumped Warbler	Setophaga coronata			WP	L	Possible	Possible	S5	-	-	forest

AL = adjacent lands, WP = within property
 relative abundance within Property - L = low, M = medium, H = high
 includes adjacent lands within 100 m of property perimeter

^{4.} the highest breeding status reported in the OBBA for Square 17NK86
5. Provincial Rank: S4 = Apparently Secure, S5 = Secure

^{6.} Federal Status: SC = Special Concern

^{7.} Provincial Status: SC = Special Concern

^{8.} based on the Ontario Breeding Bird Atlas (OBBA)

Table 4: Priority Bird Species Reported for OBBA Square 17NK86

Species			SARO	SARA	
Common Name	Scientific Name	SRank ¹	Status ²	Status ³	Primary Habitat Association ⁴
Barn Swallow	Hirundo rustica	S4	THR	THR	manmade structures
Bobolink	Dolichonyx oryzivorus	S4	THR	THR	grasslands, hayfields (usually > 5 ha)
					moist coniferous-deciduous forest (typcially
Canada Warbler	Wilsonia canadensis	S4	THR	SC	>10 ha) with well-developed understory
					canopy of mature deciduous interior forest
Cerulean Warbler	Setophaga cerulea	S3	THR	END	(>10 ha)
Chimney Swift	Chaetura pelagica	S4	THR	THR	manmade structures
Eastern Meadowlark	Sturnella magna	S4	THR	THR	grasslands, hayfields (usually > 5 ha)
					deciduous and mixed forest with
Eastern Wood-pewee	Contopus virens	S4	SC	SC	edges/openings
					early successional habitat patches within
Golden-winged Warbler	Vermivora chrysoptera	S4	SC	THR	forest
Grasshopper Sparrow	Ammodramus savannarum	S4	SC	SC	sparesly vegetated grasslands >30 ha
Least Bittern	Ixobrychus exilis	S4	THR	THR	expansive marsh habitat
					boreal forest, nesting mainly in coniferous
Olive-sided Flycatcher	Contopus cooperi	S4	SC	THR	trees
					mature deciduous or conifer-deciduous
Wood Thrush	Hylocichla mustelina	S4	SC	THR	forests

^{1 -} Provincial Rank - S3 = Vulnerable, S4 = Apparently Secure

^{2 -} Species at Risk in Ontario - SC = Special Concern, THR = Threatened

^{3 -} Species at Risk Act (Canada) - SC = Special Concern, THR = Threatened, END = Endangered

^{4 -} as reported in the Ontario Breeding Bird Atlas (OBBA)

Table 5: Reptile and Amphibian Species Reported for OARA Square 17NK86

Reported	I Species ¹		SARO	SARA	
Common Name	Scientific Name	SRank ²	Status ³	Status ⁴	Primary Habitat Association ⁵
American Bullfrog	Lithobates catesbeianus	S5	-	-	large permanent waterbodies
- S					variety of habitats, including heavily forested areas -
American Toad	Anaxyrus americanus	S5	-	-	breed in warm shallow waters
					shallow lakes, ponds and wetlands with clean water
Blanding's Turtle	Emydoidea blandingii	S3	THR	END	and mucky bottoms
Blue-spotted Salamander	Ambystoma laterale	S4	-	-	variety of woodland habitats as well as swamps
					diverse habitats, including forests, wetlands, forest
Dekay's Brownsnake	Storeria dekayi	S5	NAR	NAR	clearings, edge habitats
Eastern Foxsnake (Georgian Bay					shorelines, prairies, savannahs, rock barrens and
population)	Pantherophis gloydi	S3	THR	END	wetlands (most commonly on shoreline edges)
					habitat generalist (forests, shrublands, wetlands,
Eastern Gartersnake	Thamnophis sirtalis sirtalis	S5	-	-	fields, rocky areas, urban areas).
					fields, forests, shrubland, beaches and old dune
Eastern Hog-nosed Snake	Heterodon platirhinos	S3	THR	THR	habitat - prefers sandy, well-drained soils
	ļ			0.0	open habitats - rocky outcrops, fields and forest
Eastern Milksnake	Lampropeltis triangulum	S4	NAR	SC	edge
		00	00	00	rivers, lakes and ponds with a slow current and soft
Eastern Musk Turtle	Sternotherus odoratus	S3	SC	SC	bottom
	District designation	0.5			mature woodlands with lots of fallen logs, coarse
Eastern Red-backed Salamander	Plethodon cinereus	S5	-	-	woody debris and leaf litter
E. I. 1911 / 9 / 1 911 / 1					found along to water (wetlends and the charalines
Five-lined Skink (Southern Shield	Diagtic days for a jetus	S3	SC	sc	found close to water (wetlands and the shorelines
population)	Plestiodon fasciatus	53	SC	SC	of lakes and rivers), generally near forests
					enhagnum hage hag based streams and flood
Four-toed Salamander	Homidaetylium seutatum	S4	NAR	NAR	sphagnum bogs, bog-based streams and flood plains in woodland areas - forage in nearby forests
Gray Treefrog	Hemidactylium scutatum Hyla versicolor	S5	-	-	various plant communities near permanent water
Green Frog	Lithobates clamitans	S5	_		shallow permanent waterbodies
Closhiriog	Ekinobates siamitans	1 00			habitat generalist (forests, meadows, shoreline
Massasauga (Great Lakes / St.					habitats, wetlands, rock barrens, grasslands and
Lawrence population)	Sistrurus catenatus	S3	THR	THR	old fields) generally associated with water
					ponds, marshes, lakes, or slow moving creeks with
Midland Painted Turtle	Chrysemys picta marginata	S4	-	_6	soft substrates and basking sites
	, , , ,	1			large, cold, permanent ponds, lakes and slow-
Mink Frog	Lithobates septentrionalis	S5	-	-	moving rivers with abundant vegetation
Northern Leopard Frog	Lithobates pipiens	S5	NAR	NAR	relatively permanent ponds without fish
					large rivers and lakes with slow-moving water and a
Northern Map Turtle	Graptemys geographica	S3	SC	SC	soft bottom
					forested areas, most common in areas with shallow
Northern Ring-necked Snake	Diadophis punctatus	S4	-	-	soil and surface bedrock
					in or near permanent bodies fresh water (lakes,
Northern Watersnake	Nerodia sipedon sipedon	S5	NAR	NAR	rivers and wetlands)
		_			forest edge and fields with abundant ground cover
Red-bellied Snake	Storeria occipitomaculata	S5	-	-	(logs, rocks, scrap piles and building foundations)
Red-spotted Newt	Notophthalmus viridescens	S5	-	-	ponds and lakes, and surrounding damp woodlands
					various open habitatst (fields, wetland edges, forest
0	On hand a second "				clearings and open woodlands) most often in
Smooth Greensnake	Opheodrys vernalis	S4	-	-	habitats with dense herbaceous vegetation
					most freshwater habitats, most often with slow-
Channing Turdle	Chaludra as manting	0.4	00	00	moving water, soft substrates and abundant
Snapping Turtle	Chelydra serpentina	S4	SC	SC	vegetation
Spotted Salamander	Ambystoma maculatum Pseudacris crucifer	S4	-	-	forest openings, specifically large rock outcrops temporary woodland ponds, or swamps
Spring Peeper		S5 S5	-	-	
Wood Frog	Lithobates sylvaticus	ა ၁	-	-	vernal woodland pools

^{1 -} Includes only those species with more than one reported occurrence since 2000

^{2 -} Provincial Rank - S3 = Vulnerable, S4 = Apparently Secure, S5 = Secure

^{3 -} Species at Risk in Ontario - NAR = Not at Risk, SC = Special Concern
4 - Species at Risk Act (Canada) - NAR = Not at Risk, SC = Special Concern
5 - as reported in the Ontario Amphibian and Reptile Atlas

^{6 -} recently recommended as Special Concern by COSEWIC, but not yet listed under SARA

Table 6: NHIC Element Occurrences (EO) near the Gilwood Property


	II		SARO	SARA	
Common Name	Scientific Name	SRank ¹	Status ²	Status ³	Primary Habitat
Massasauga (Great Lakes / St. Lawrence population)	Sistrurus catenatus (pop. 1)	S3	THR	THR	habitat generalist, typically in areas associated with water
Snapping Turtle	Chelydra serpentina	S4	SC	SC	various freshwater habitats, most often with slow-moving water, soft substrates and abundant vegetation
Blanding's Turtle	Emydoidea blandingii	S3	THR	END	shallow lakes, ponds and wetlands with clean water and mucky bottoms
Northern Map Turtle	Graptemys geographica	S3	SC	SC	large rivers and lakes with slow-moving water and a soft bottom
Bobolink	Dolichonyx oryzivorus	S4	THR	THR	grasslands, hayfields (usually > 5 ha)
Eastern Wood-pewee	Contopus virens	S4	SC	SC	deciduous and mixed forest with edges/openings
Eastern Meadowlark	Sturnella magna	S4	THR	THR	grasslands, hayfields (usually > 5 ha)
Wood Thrush	Hylocichla mustelina	S4	SC	THR	mature deciduous or conifer-deciduous forests

^{1 -} Provincial Rank - S3 = Vulnerable, S4 = Apparently Secure

EO records obtained for NHIC 1-km squares within ~ 2-km of the Property (12 squares total)

^{2 -} Species at Risk in Ontario - SC = Special Concern, END = Endangered, THR = Threatened

^{3 -} Species at Risk Act (Canada) - SC = Special Concern, END - Endangered, THR = Threatened



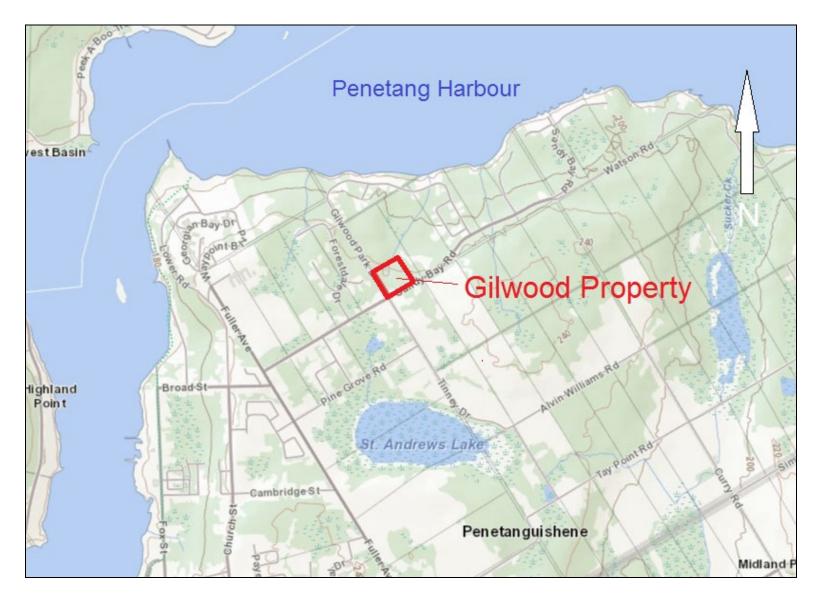


Figure 1 - Property Location

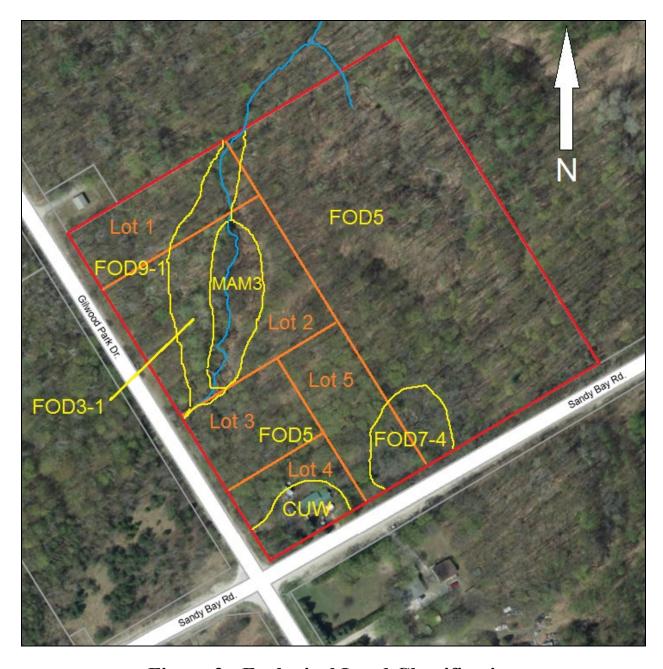


Figure 2 - Ecological Land Classification

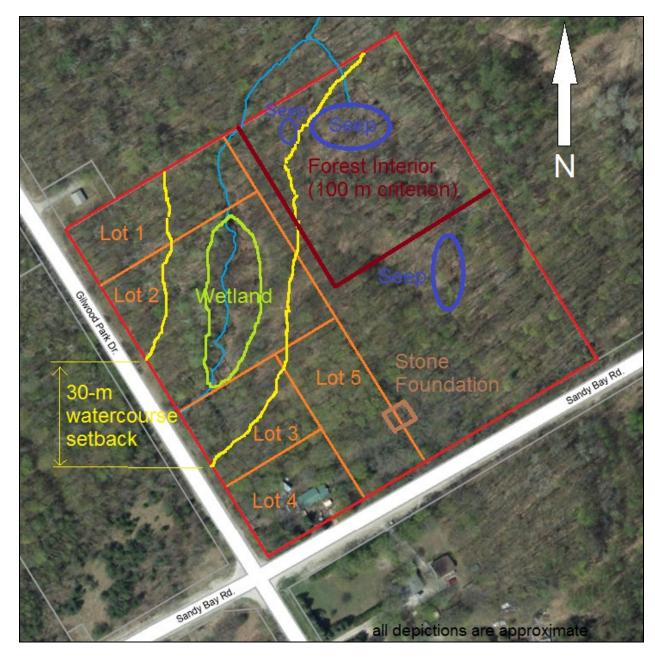

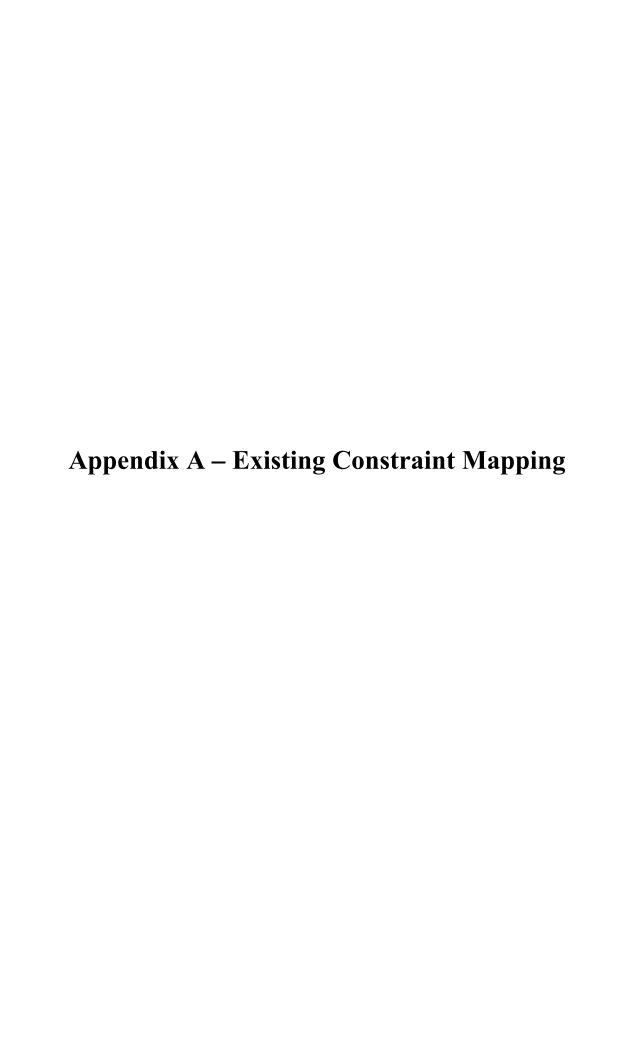


Figure 3 - Key Site Features





Ministry of Natural Resources and Forestry Ontario 😚 Make-a-Map: Natural Heritage Areas

MNRF mapped woodlands and wetlands

Map created:11/2/2021



Legend

Assessment Parcel

Earth Science Provincially Significant/sciences de la terre d'importance

Earth Science Regionally Significant/sciences de la terre d'importance régionale

Life Science Provincially Significant/sciences de la vie d'importance provinciale

Life Science Regionally Significant/sciences de la vie d'importance régionale

Evaluated Wetland

Provincially Significant/considérée d'importance provinciale

Non-Provincially Significant/non considérée d'importance provinciale

Unevaluated Wetland

Woodland

Conservation Reserve

Provincial Park

Natural Heritage System

0.2 Kilometres Absence of a feature in the map does not mean they do not exist in this area. 0.08

This map should not be relied on as a precise indicator of routes or locations, nor as a guide to navigation. The Ontario Ministry of Natural Resources and Forestry(OMNRF) shall not be liable in any way for the use of, or reliance upon, this map or any information on this map.

© Copyright for Ontario Parcel data is held by Queen's Printer for Ontario and its licensors and may not be reproduced without permission. THIS IS NOT A PLAN OF SURVEY.

Imagery Copyright Notices: DRAPE @ Aéro-Photo (1961) Inc., 2008 - 2009 GTA 2005 / SWOOP 2006 / Simcoe-Muskoka-Dufferin © FirstBase Solutions, 2005 / 2006 / 2008 © Queen's Printer for Ontario, 2021



Ontario Ministry of Natural Resources and Forestry
Make-a-Map: Natural Heritage Areas

MNRF Mapped Wetlands and Woodlands

Map created:11/6/2021



Legend Evaluated Wetland Provincially Significant/considérée d'importance provinciale Non-Provincially Significant/non considérée d'importance provinciale Unevaluated Wetland Woodland Conservation Reserve Provincial Park Natural Heritage System

1.3 O 0.65 1.3 Kilometres Absence of a feature in the map does not mean they do not exist in this area.

This map should not be relied on as a precise indicator of routes or locations, nor as a guide to navigation. The Ontario Ministry of Natural Resources and Forestry(OMNRF) shall not be liable in any way for the use of, or reliance upon, this map or any information on this map.

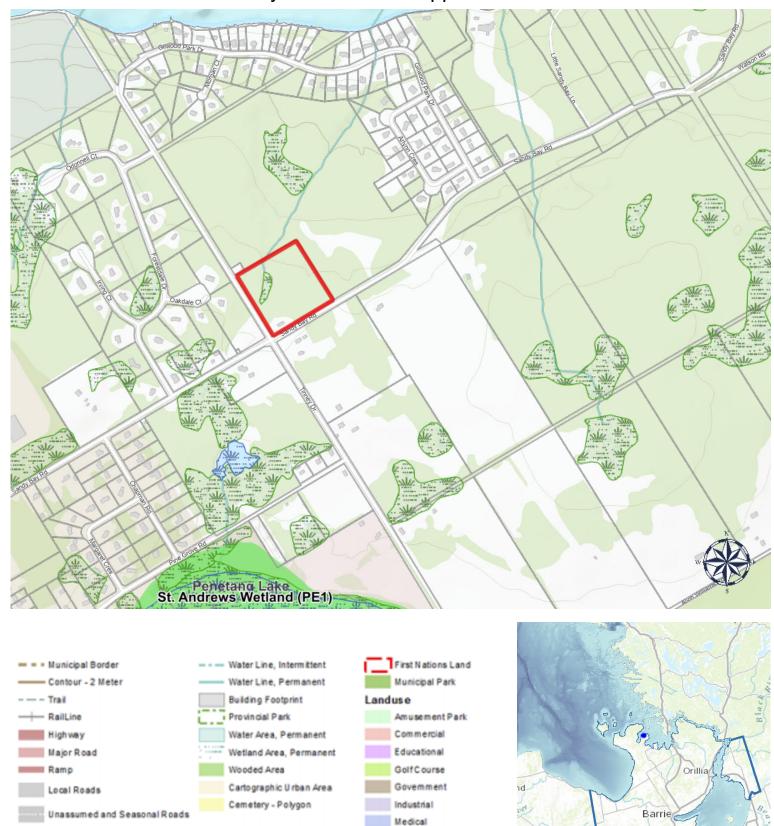
© Copyright for Ontario Parcel data is held by Queen's Printer for Ontario and its licensors and may not be reproduced without permission. THIS IS NOT A PLAN OF SURVEY.

Imagery

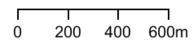
Imagery Copyright Notices: DRAPE © Aéro-Photo (1961) Inc., 2008 - 2009 GTA 2005 / SWOOP 2006 / Simcoe-Muskoka-Dufferin © FirstBase Solutions, 2005 / 2006 / 2008 © Queen's Printer for Ontario, 2021



County of Simcoe - Mapped Features

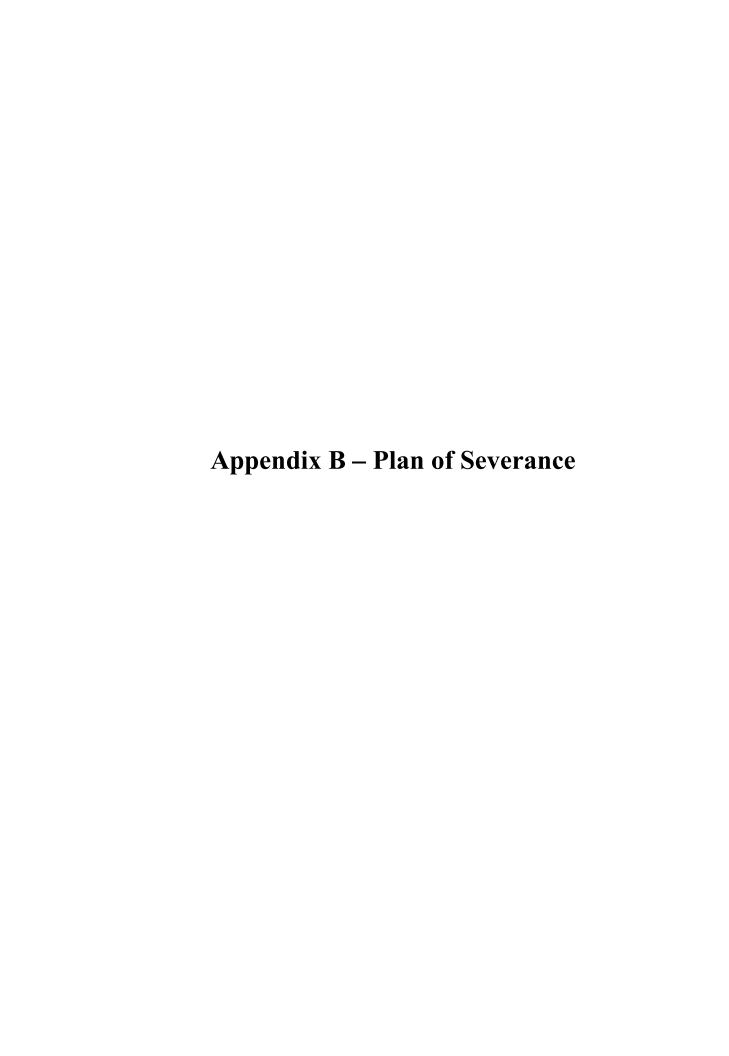


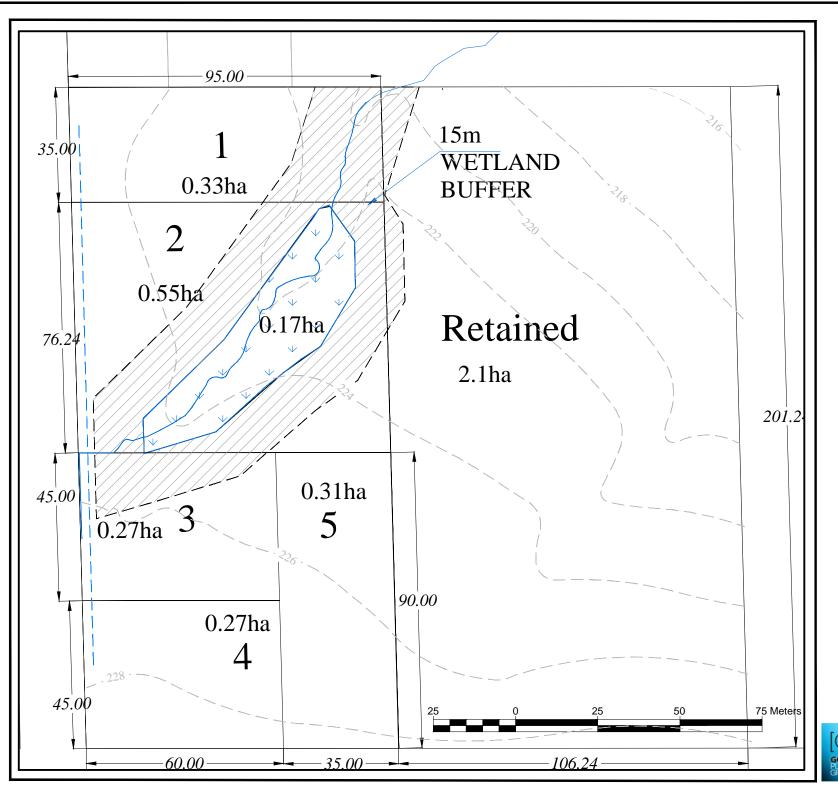
This map, either in whole or in part, may not be reproduced without the written authority from® The Corporation of the County of Simcoe. This map is intended for personal use, has been produced using data from a variety of sources and may not be current or accurate. Produced (in part) under license from: ® Her Majesty the Queen in Right of Canada, Department of Natural Resources: ® Queens Printer, Ontario Ministry of Natural





1:15,118





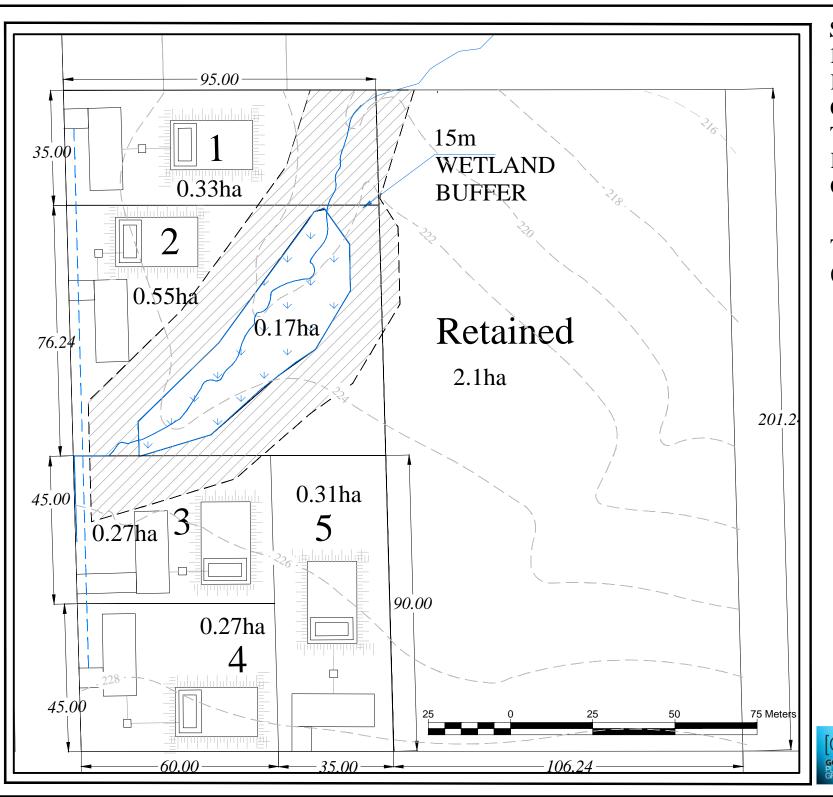
Severance Plan 1230 Sandy Bay Road, Lot 14, Concession 3, Town of Penetanguishene Ontario

Figure 3





Goodreid Planning Group Development & Municipal Planning Brian J. Goodreid, MCIP, RPP Consulling Planner, Principal 274 Burton Ave., Sulie 1201, Barrie-Ontario, L4N 5W4 Office 705-331-5717 Home 705-331-5718



Site Plan -1230 Sandy Bay Road, Lot 14, Concession 3, Town of Penetanguishene Ontario

Typical Layout (Conceptual)

Figure 4





Goodreid Planning Group Development & Municipal Planning Brian J. Goodreid, MCIP, RPP Consulling Planner, Principal 274 Burton Ave., Sulie 1201, Barrie-Ontario, L4N 5W4 Office 705-331-5717 Home 705-331-5718

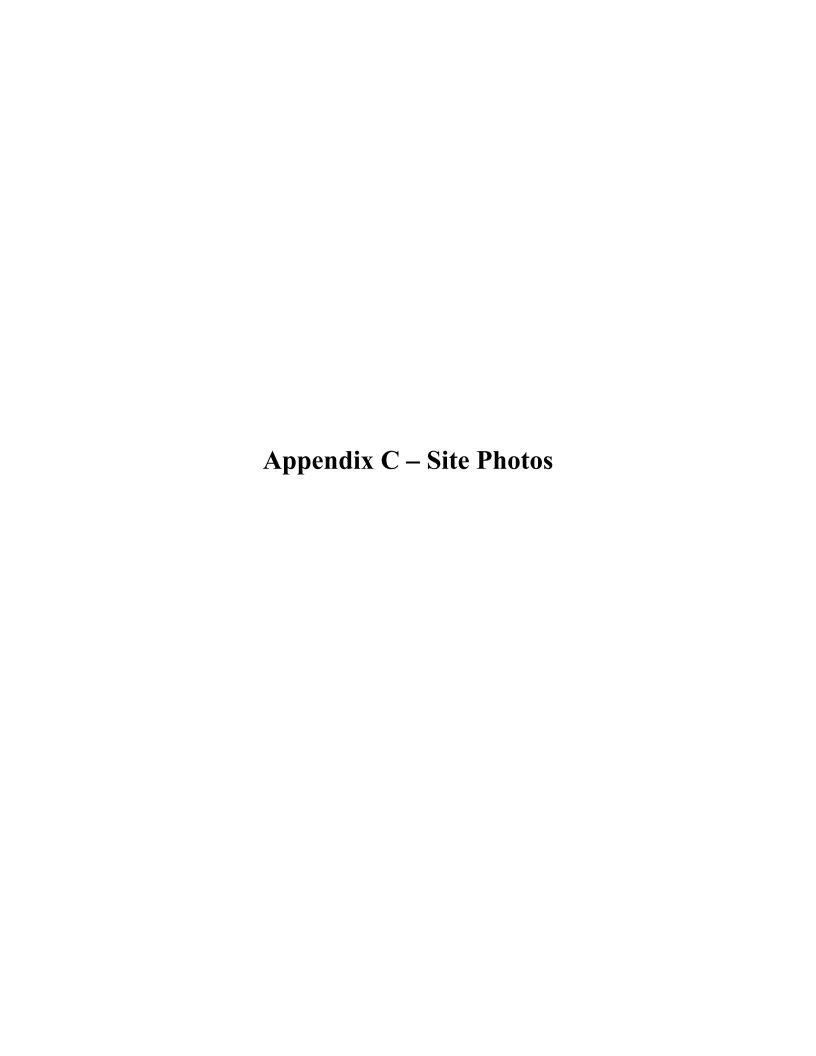




Photo 1- Oak-Maple Deciduous Forest (FOD9-1) in front upper portion front half of Lot 1



Photo 2 - Poplar Deciduous Forest (FOD3) in rear lower portion of Lot 1



Photo 3 - Relatively young Sugar Maple Deciduous Forest (FOD5) in Lot 3



Photo 4 - More mature Sugar Maple forest (FOD5) within back of Lot 4



Photo 5 - Sugar Maple forest (FOD5) within upper portion of retained parcel.



Photo 6 - Sugar Maple forest (FOD5) within lower portion of retained parcel.



Photo 7 - Black Walnut Deciduous Forest (FOD7-4) in front half of Lot 5. Not remnant stone foundation, which potentially supports SWH function



Photo 8 - North face of remnant stone foundation on east edge of Lot 5



Photo 9 - Typical appearance of riparian wetland (MAM community) in back half of Lot 2



Photo 10 - Watercourse just north of Gilwood Property boundary